

London Borough of Croydon review of polling districts and polling places 2019

(Acting) Returning Officer's report on existing arrangements and recommendations for changes

Contents

| Contact information | Page 2 |
|---|---------|
| 1. Introduction | Page 3 |
| 2. Scope of the review | Page 3 |
| 3. Methodology | Page 4 |
| 4. Review timetable | Page 4 |
| 5. Making representations | Page 4 |
| 6. Summary of report and recommendations | Page 5 |
| Appendix 1- Current Polling Districts in by Parliamentary Constituency | Page 9 |
| Appendix 2 - Addiscombe East Ward | Page 13 |
| Appendix 3 - Addiscombe West Ward | Page 15 |
| Appendix 4 - Bensham Manor Ward | Page 17 |
| Appendix 5 - Broad Green Ward | Page 19 |
| Appendix 6 - Coulsdon Town Ward | Page 21 |
| Appendix 7 - Crystal Palace and Upper Norwood Ward | Page 24 |
| Appendix 8 - Fairfield Ward | Page 27 |
| Appendix 9 - Kenley Ward | Page 30 |
| Appendix 10 - New Addington North Ward | Page 33 |
| Appendix 11 - New Addington South Ward | Page 35 |
| Appendix 12 - Norbury and Pollards Hill Ward | Page 37 |
| Appendix 13 - Norbury Park Ward | Page 39 |
| Appendix 14 - Old Coulsdon Ward | Page 41 |
| Appendix 15 - Park Hill and Whitgift Ward | Page 44 |
| Appendix 16 - Purley Oakes and Riddlesdown Ward | Page 46 |
| Appendix 17 - Purley and Woodcote Ward | Page 49 |
| Appendix 18 - Sanderstead Ward | Page 51 |
| Appendix 19 - Selhurst Ward | Page 53 |
| Appendix 20 - Selsdon and Addington Village Ward | Page 55 |
| Appendix 21 - Selsdon Vale and Forestdale Ward | Page 57 |
| Appendix 22 - Shirley North Ward | Page 59 |
| Appendix 23 - Shirley South Ward | Page 61 |
| Appendix 24 - South Croydon Ward | Page 63 |
| Appendix 25 - South Norwood Ward | Page 65 |
| Appendix 26 - Thornton Heath Ward | Page 68 |
| Appendix 27 - Waddon Ward | Page 70 |
| Appendix 28 - West Thornton Ward | Page 73 |
| Appendix 29 - Woodside Ward | Page 75 |

Contact information

Information on who can make representations and where to address representations is given on page 4. Should you wish to speak to someone about this review or want further information please contact:

Seth Alker, Head of Electoral Services Croydon Council Town Hall, Katharine Street Croydon CR9 1DE

Telephone: 020 8604 7469 Email: <u>electoral.services@croydon.gov.uk</u> or visit <u>www.croydon.gov.uk/pollingreview</u>

1. Introduction

The Representation of the People Act 1983 and the Electoral Administration Act 2013 require each local authority to undertake periodic compulsory reviews of polling districts and polling places for UK Parliamentary elections. In accordance with these Acts, the next review must be completed by 31 January 2020.

The last compulsory review took place in 2014-15. There was a non-statutory review of polling districts and polling places in 2017 prior to the introduction of new local government wards in February 2018.

Prior to this review an audit of all the existing polling places was conducted. The audit examined the suitability of the polling places relating to their facilities and access for all voters including disabled voters.

As part of this review, the (Acting) Returning Officer must submit comments on existing arrangements and proposals for the future. This report constitutes the Croydon Council's initial proposals for future arrangements. Jo Negrini, the Chief Executive of Croydon Council is the (Acting) Returning Officer for the Croydon Central, Croydon North and Croydon South parliamentary constituencies.

A consultation period will run from 5 August 2019 – 2 September 2019

2. Scope of this review

Polling districts and polling places are fixed by the local authority, in this case Croydon Council.

Polling districts are geographical areas created by sub-dividing the Croydon electoral area into smaller parts for voting.

Each polling district must be allocated a polling place which is a building or area in which the polling stations will be situated.

A "polling station" is a desk in the polling place at which ballot papers are issued. The number of polling stations at each polling place will be determined by the Returning Officer in advance of any election and will vary according to the size of the eligible electorate at that election and the likely turnout.

This review is regarding the polling districts used at parliamentary elections and will be subdivisions of the Croydon Central, Croydon North and Croydon South parliamentary constituencies.

However these polling districts will also be used at Local Government elections and any future referendums. Therefore polling district boundaries will not cross existing Local Government Ward Boundaries.

This review of polling districts and polling places will not affect Parliamentary Constituency or Local Government Ward boundaries.

3. Methodology

The principles underlying Croydon's approach to polling districts and polling places are:

- To retain, as far as possible, the current network of polling places and polling districts for the majority of electors to minimise disruption to voters.
- To ensure that, in line with Electoral Commission's guidelines, no more than 2,500 electors are allocated to each polling station.
- To ensure, as far as practicable, that polling places are accessible to people with disabilities.

The pattern of provision will never be ideal or suit all electors, but the current boundaries and places were drawn to try and maximise convenience to electors by using the best locations available.

4. Review timetable

5 August 2019

- Publication of the Notice of Review
- Publication of the (Acting) Returning Officer's Report on the existing arrangements and proposals for the future
- Start of the Consultation period

2 September 2019

- End of the Consultation period
- 16 October 2019
 - Final Report on the Review for approval by Full Council.
- 01 December 2019
 - Publication of revised electoral register. Any changes to existing arrangements take effect.

5. Making representations

Electors may make representations to Croydon Council regarding the review and the content of this report. Croydon Council would also welcome any person or body with expertise in access for persons with any type of disability, to make a representation or comment on the content of this report. Persons or bodies making representations should, if possible, propose alternative places that may be used as polling places.

The consultation period will run from Monday 5 August until Monday 2 September 2019.

Maps showing the existing polling district boundaries are included in appendices 2-29 below. They show the current polling district boundaries and polling places. These came into force in February 2018 and were used at the Local Government elections in May 2018 and at the European Parliamentary election in May 2019. A map of all the existing polling districts is also available on Croydon Council's website: www.croydon.gov.uk/pollingreview Information and documents regarding the review can be obtained from:

Seth Alker, Head of Electoral Services Croydon Council Town Hall Katharine Street Croydon CR9 1DE

www.croydon.gov.uk/pollingreview

Representations should be made in writing to the above address, or emailed to <u>electoral.services@croydon.gov.uk</u>

Croydon Council Officers will investigate any representations. Final recommendations, taking into account the (Acting) Returning Officer's comments and representations made during the Consultation period, will be made in a report to the Full Council on 16 October 2019. Full Council will be asked to consider and approve the recommendations.

Any changes to the existing polling district boundaries agreed by Full Council will be incorporated into the electoral register published on 1 December 2019.

Should a General election or Referendum take place in the autumn of 2019, the publication of the electoral register and any changes had as a result of this review will be delayed to February 2020.

6. Summary of report and recommendations

For ease of reference, the current arrangements and recommendations for future arrangements are reviewed by Local Government Ward. The Polling Districts in each Parliamentary Constituency are listed in Appendix 1 below.

A detailed assessment of each Ward and the recommendations for them can be found in Appendices 2 – 29 below. This includes maps showing the existing polling district boundaries and polling places and electorate figures (as at June 2019).

The summary of the recommendations are as follows.

Addiscombe East Ward

Polling place for polling district ADE3 changed to the Public Library, Ashburton Learning Village. No other changes are recommended. See Appendix 2 for more information.

Addiscombe West Ward

No change to current arrangements are recommended. See Appendix 3 for more information.

Bensham Manor Ward

No change to current arrangements are recommended. See Appendix 4 for more information.

Broad Green Ward

No change to current arrangements are recommended. See Appendix 5 for more information.

Coulsdon Town Ward

No change to current arrangements are recommended. See Appendix 6 for more information.

Crystal Palace and Upper Norwood Ward

Amend the electoral register to move the addresses on Beulah Hill from CPU5 to CPU4 polling district. No other changes are recommended. See Appendix 7 for more information.

Fairfield Ward

Split the existing polling district FFD2 down the centre of Wellesley Road. All properties east of the new boundary to remain in FFD2 polling district. All properties west of the new boundary to be part of a new FFD6 polling district.

The polling place for the amended FFD2 polling district would be located at a new venue on the east side of Wellesley Road. This could be Bedford Hall, 72-74 Wellesley Rd, Croydon CR0 2AR or another suitable alternative in the district.

The polling place for the new FFD6 polling district to be located at St Michael's Parish Church Hall, Poplar Walk, Croydon, CR0 1UA (currently polling place for FFD2).

Following completion of renovation work, The Tamworth Hub to be assessed for its suitability as a polling place for polling district FFD1.

See Appendix 8 for more information.

Kenley Ward

Move the streets in KLY1 polling district that are located at the top of the hill from KLY1 Polling District to KLY4 Polling District so that the electors can vote at Hayes Primary School, Hayes Lane which is located a little further along the ridge of the hill. See Appendix 9 for more information.

New Addington North Ward

Amend the electoral register to move addresses on Lodge Lane from NAN1 to NAN3 polling district. No other changes recommended. See Appendix 10 for more information.

New Addington South Ward

Continue with the current arrangements until the polling place for NAS1 polling district, Addington Community Association is no longer available. Then move the polling place to the new Leisure Centre building or another suitable venue. See Appendix 11 for more information

Norbury and Pollards Hill Ward

No change to current arrangements are recommended. See Appendix 12 for more information.

Norbury Park Ward

Amend the electoral register to move addresses on Gibson's Hill from NPK5 to NPK1 polling district. No other changes are recommended. See Appendix 13 for more information.

Old Coulsdon Ward

Merge OCN1 and OCN3 polling district – as polling district OCN1. OCN6 polling district renamed as polling district OCN3. No other changes are recommended. See Appendix 14 for more information.

Park Hill and Whitgift Ward

Formalise the arrangement that the Main Hall, St Matthew's Church, Chichester Road, Park Hill, Croydon, CR0 5NQ is designated as the polling place for polling district PHW2. No other changes are recommended. See Appendix 15 for more information.

Purley Oakes and Riddlesdown Ward

Amend the electoral register to move addresses on Riddlesdown Road from POR3 to POR1 polling district and move properties on Brighton Road from POR2 to POR1 polling district. No other changes are recommended. See Appendix 16 for more information.

Purley and Woodcote Ward

No change to current arrangements are recommended. See Appendix 17 for more information.

Sanderstead Ward

No change to current arrangements are recommended. See Appendix 18 for more information.

Selhurst Ward

Amend the electoral register to move addresses on Selhurst Road from SEL2 to SEL1 polling district. No other changes are recommended. See Appendix 19 for more information.

Selsdon and Addington Village

Amend the electoral register to move addresses on Selsdon Park Road from SAV2 to SAV3 polling district. No other changes are recommended. See Appendix 20 for more information.

Selsdon Vale and Forestdale Ward

No change to current arrangements are recommended. See Appendix 21 for more information.

Shirley North Ward

No change to current arrangements are recommended. See Appendix 22 for more information.

Shirley South Ward

Amend the electoral register to move addresses on Lime Tree Grove from SHS4 to SHS3 polling district. No other changes are recommended. See Appendix 23 for more information.

South Croydon Ward

No change to current arrangements are recommended. See Appendix 24 for more information.

South Norwood Ward

Amend the electoral register to move addresses in Clifton Road from SND5 to SND6 polling district. No other changes are recommended. See Appendix 25 for more information.

Thornton Heath Ward

Amend the electoral register to move addresses in Grange Road from THN3 to THN4 polling district. No other changes are recommended. See Appendix 26 for more information

Waddon Ward

No change to current arrangements are recommended. See Appendix 27 for more information.

West Thornton Ward

No change to current arrangements are recommended. See Appendix 28 for more information.

Woodside Ward

Amend the electoral register to move addresses on Portland Road from WDS3 to WDS1 and WDS2 polling districts. No other changes. See Appendix 29 for more information.

Jo Negrini (Acting) Returning Officer Croydon Central, Croydon North and Croydon South Parliamentary Constituencies

5 August 2019

Current Polling Districts in each Parliamentary Constituency

Croydon Central Constituency

| Polling District | Ward |
|------------------|-------------------------------|
| ADE1 | Addiscombe East |
| ADE2 | Addiscombe East |
| ADE3 | Addiscombe East |
| ADE4 | Addiscombe East |
| ADW1 | Addiscombe West |
| ADW2 | Addiscombe West |
| ADW3 | Addiscombe West |
| ADW4 | Addiscombe West |
| ADW5 | Addiscombe West |
| FFD2 | Fairfield |
| FFD3 | Fairfield |
| FFD4 | Fairfield |
| FFD5 | Fairfield |
| NAN1 | New Addington North |
| NAN2 | New Addington North |
| NAN3 | New Addington North |
| NAN4 | New Addington North |
| NAS1 | New Addington South |
| NAS2 | New Addington South |
| NAS3 | New Addington South |
| NAS4 | New Addington South |
| PHW1 | Parkhill and Whitgift |
| PHW2 | Parkhill and Whitgift |
| PHW3 | Parkhill and Whitgift |
| SAV1 | Selsdon and Addington Village |
| SAV2 | Selsdon and Addington Village |
| SAV3 | Selsdon and Addington Village |
| SVF3 | Selsdon Vale and Forestdale |
| SVF4 | Selsdon Vale and Forestdale |
| SHN1 | Shirley North |
| SHN2 | Shirley North |
| SHN3 | Shirley North |
| SHN4 | Shirley North |
| SHN5 | Shirley North |
| SHN6 | Shirley North |
| SHN7 | Shirley North |
| SHS1 | Shirley South |
| SHS2 | Shirley South |
| SHS3 | Shirley South |
| SHS4 | Shirley South |

| SCN1 | South Croydon |
|------|---------------|
| WDS1 | Woodside |
| WDS2 | Woodside |
| WDS3 | Woodside |
| WDS4 | Woodside |
| WDS5 | Woodside |
| WDS6 | Woodside |

Croydon North Constituency

| Polling District | Ward |
|------------------|----------------------------------|
| BMR1 | Bensham Manor |
| BMR2 | Bensham Manor |
| BMR3 | Bensham Manor |
| BMR4 | Bensham Manor |
| BMR5 | Bensham Manor |
| BMR6 | Bensham Manor |
| BGN1 | Broad Green |
| BGN2 | Broad Green |
| BGN3 | Broad Green |
| BGN4 | Broad Green |
| BGN5 | Broad Green |
| BGN6 | Broad Green |
| BGN7 | Broad Green |
| CPU1 | Crystal Palace and Upper Norwood |
| CPU2 | Crystal Palace and Upper Norwood |
| CPU3 | Crystal Palace and Upper Norwood |
| CPU4 | Crystal Palace and Upper Norwood |
| CPU5 | Crystal Palace and Upper Norwood |
| CPU6 | Crystal Palace and Upper Norwood |
| FFD1 | Fairfield |
| NPH1 | Norbury and Pollards Hill |
| NPH2 | Norbury and Pollards Hill |
| NPH3 | Norbury and Pollards Hill |
| NPH4 | Norbury and Pollards Hill |
| NPH5 | Norbury and Pollards Hill |
| NPK1 | Norbury Park |
| NPK2 | Norbury Park |
| NPK3 | Norbury Park |
| NPK4 | Norbury Park |
| NPK5 | Norbury Park |
| SEL1 | Selhurst |
| SEL2 | Selhurst |
| SEL3 | Selhurst |
| SEL4 | Selhurst |

| SND1 | South Norwood |
|------|----------------|
| SND2 | South Norwood |
| SND3 | South Norwood |
| SND4 | South Norwood |
| SND5 | South Norwood |
| SND6 | South Norwood |
| TNH1 | Thornton Heath |
| TNH2 | Thornton Heath |
| TNH3 | Thornton Heath |
| TNH4 | Thornton Heath |
| TNH5 | Thornton Heath |
| TNH6 | Thornton Heath |
| WDN1 | Waddon |
| WDN7 | Waddon |
| WTN1 | West Thornton |
| WTN2 | West Thornton |
| WTN3 | West Thornton |
| WTN4 | West Thornton |
| WTN5 | West Thornton |
| WTN6 | West Thornton |

Croydon South Constituency

| Polling District | Ward |
|------------------|---------------------|
| CTN1 | Coulsdon Town |
| CTN2 | Coulsdon Town |
| CTN3 | Coulsdon Town |
| CTN4 | Coulsdon Town |
| CTN5 | Coulsdon Town |
| CTN6 | Coulsdon Town |
| KLY1 | Kenley |
| KLY2 | Kenley |
| KLY3 | Kenley |
| KLY4 | Kenley |
| KLY5 | Kenley |
| OCN1 | Old Coulsdon |
| OCN2 | Old Coulsdon |
| OCN3 | Old Coulsdon |
| OCN4 | Old Coulsdon |
| OCN5 | Old Coulsdon |
| OCN6 | Old Coulsdon |
| PWC1 | Purley and Woodcote |
| PWC2 | Purley and Woodcote |
| PWC3 | Purley and Woodcote |
| PWC4 | Purley and Woodcote |

| DWCE | Durlay and Mandanta |
|------|-------------------------------|
| PWC5 | Purley and Woodcote |
| PWC6 | Purley and Woodcote |
| POR1 | Purley Oaks and Riddlesdown |
| POR2 | Purley Oaks and Riddlesdown |
| POR3 | Purley Oaks and Riddlesdown |
| POR4 | Purley Oaks and Riddlesdown |
| SAN1 | Sanderstead |
| SAN2 | Sanderstead |
| SAN3 | Sanderstead |
| SAN4 | Sanderstead |
| SAN5 | Sanderstead |
| SAN6 | Sanderstead |
| SAN7 | Sanderstead |
| SAV4 | Selsdon and Addington Village |
| SAV5 | Selsdon and Addington Village |
| SAV6 | Selsdon and Addington Village |
| SVF1 | Selsdon Vale and Forestdale |
| SVF2 | Selsdon Vale and Forestdale |
| SCN2 | South Croydon |
| SCN3 | South Croydon |
| SCN4 | South Croydon |
| SCN5 | South Croydon |
| SCN6 | South Croydon |
| WDN2 | Waddon |
| WDN3 | Waddon |
| WDN4 | Waddon |
| WDN5 | Waddon |
| WDN6 | Waddon |

Addiscombe East Ward

Current polling place and polling district Information.

ADE1 - Beverley Hall, Grant Road, Croydon, CR0 6PJNumber of properties1336Total number of Electors2307Number of postal voters408

ADE2 - St Mildred`s Church Hall, 30 Bingham Road, Croydon, CR0 7EBNumber of properties1835Total number of Electors3049Number of postal voters564

ADE3 - Ashburton Hall, Byculla Suite, Ashburton Park, Lower Addiscombe Road, CR0 6RXOrPublic Library, Ashburton Learning Village, Shirley Road, Croydon, CR9 7ALNumber of properties1035Total number of Electors1833

| Total number of Electors | 1833 |
|--------------------------|------|
| Number of postal voters | 329 |

ADE4 - Church Hall, Our Lady of the Annunciation, Bingham Road, Croydon, CR0 7ENNumber of properties755Total number of Electors1604Number of postal voters282



The current division of the Ward is satisfactory. The electorates for each polling districts are within the Electoral Commissions recommended number of electors per polling station and there is no over-whelming case for changing the boundaries so soon after the introduction of new ward and polling district boundaries in 2018.

Each polling station in the ward provides good facilities for voting, providing suitable access for voters including those with a disability.

The 2017 polling district review designated Ashburton Hall as the polling place for polling district ADE3. While the building is suitable, it is located within Ashburton Park, and additional lighting is required from the street to the building, particularly if there is a winter election at which there are longer hours without daylight. This is a significant additional expense. The location may also put electors off from voting at certain times if they have concerns over their safety entering the park after dark.

It was also not possible to use the venue at the 2019 European Parliamentary elections because of another booking. The Public Library at Ashburton Learning Village was used instead. This venue had previously been a polling station for many years, and it is in the building tenancy agreement that it is made available to be used as a polling place if needed. Using the Public Library on a permanent basis would ensure consistency for electors, reduce costs and alleviate some potential security concerns from electors.

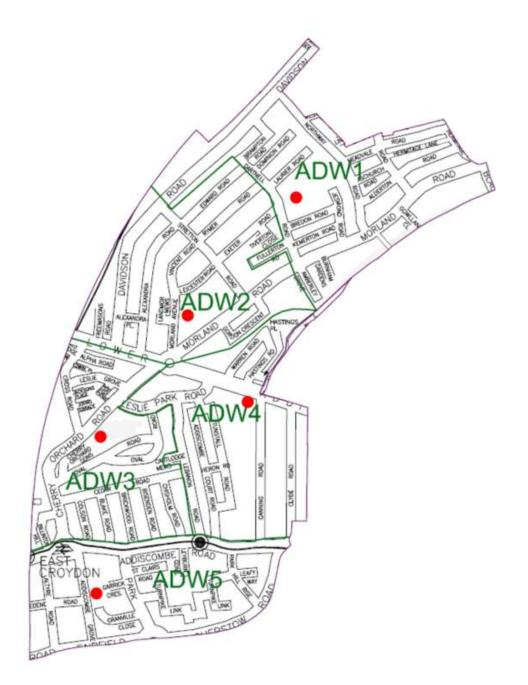
Recommendation:

The polling place for polling district ADE3 should be changed to the Public Library, Ashburton Learning Village. No other changes are recommended.

Addiscombe West Ward

Current polling place and polling district Information.

ADW1 - Davidson Primary School, Dartnell Road Entrance, Croydon CR0 6JA Number of properties 1377 Total number of Electors 2394 Number of postal voters 339 ADW2 - Sir Philip Game Youth Centre, 38 Morland Avenue, Croydon, CR0 6EA Number of properties 1444 Total number of Electors 2260 Number of postal voters 369 ADW3 - ARK Oval Primary School, Cherry Orchard Road, Croydon, CR0 6BA Number of properties 1369 Total number of Electors 1982 Number of postal voters 335 ADW4 - Christ Church Methodist Hall, 114 Lower Addiscombe Road, Croydon, CR0 6AD Number of properties 1538 Total number of Electors 2135 Number of postal voters 355 ADW5 - East Croydon UR Church Hall, Addiscombe Grove, Croydon, CR0 5LP Number of properties 1241 Total number of Electors 1729 Number of postal voters 338



The current division of the Ward is satisfactory. The electorates for each polling districts are within the Electoral Commissions recommended number of electors per polling station and there is no over-whelming case for changing the boundaries so soon after the introduction of new Ward and Polling District boundaries in 2018.

Each polling station in the ward provides good facilities for voting, providing suitable access for voters including those with a disability.

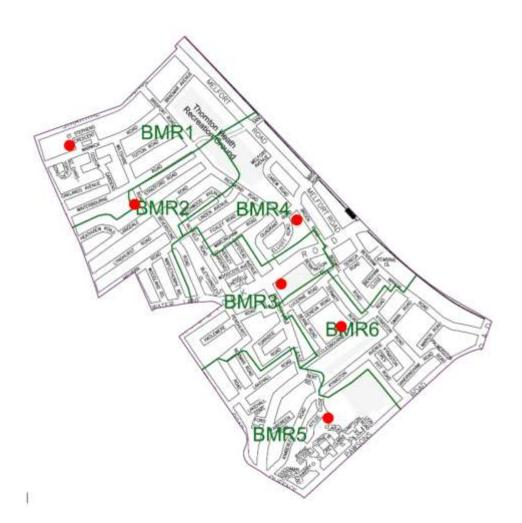
Recommendation:

No changes to the current arrangements are recommended.

Bensham Manor Ward

Current polling place and polling district Information

| BMR1 - St Stephen's Church | h Hall, Warwick Road, Thornton Heath, CR7 7NH | |
|---|--|--|
| Number of properties | 1036 | |
| Total number of Electors | 1895 | |
| Number of postal voters | 245 | |
| BMR2 - Winterbourne Youth | Centre, Winterbourne Road, Thornton Heath, CR7 7QT | |
| Number of properties | 902 | |
| Total number of Electors | 1908 | |
| Number of postal voters | 259 | |
| BMR3 - Age UK Croydon (So | cratchley Hall) 81 Brigstock Road, Thornton Heath, CR7 7JH | |
| Number of properties | 993 | |
| Total number of Electors | 1635 | |
| Number of postal voters | 255 | |
| BMR4 - St Andrew`s Church | Hall, Quadrant Road, Thornton Heath, CR7 7DA | |
| Number of properties | 1110 | |
| Total number of Electors | 1936 | |
| Number of postal voters | 266 | |
| BMR5 - Ecclesbourne Primary School - Pegasus Trust, Attlee Close, Thornton Heath, CR7 7FA | | |
| Number of properties | 1142 | |
| Total number of Electors | 1889 | |
| Number of postal voters | 273 | |
| BMR6 - Bensham Manor Sch | hool, Ecclesbourne Road, Thornton Heath, CR7 7BN | |
| Number of properties | 1158 | |
| Total number of Electors | 1853 | |
| Number of postal voters | 255 | |



The current division of the Ward is satisfactory. The electorates for each polling districts are within the Electoral Commissions recommended number of electors per polling station and there is no over-whelming case for changing the boundaries so soon after the introduction of new ward and polling district boundaries in 2018.

Each polling place in the ward provides good facilities for voting, providing suitable access for voters including those with a disability.

The polling place for polling district BMR2, Winterbourne Youth Centre, Winterbourne Road was unavailable for the European Parliamentary elections in 2019 due to renovation works taking place at the venue. The polling station for the polling district was instead located at St Stephen's Church Hall, Warwick Road where the polling station for BMR1 is located. The venue was big enough to accomdate this and can continue to be used for two station while the renovation work is completed. Winterbourne Youth Centre will be available again in the future as a polling station venue.

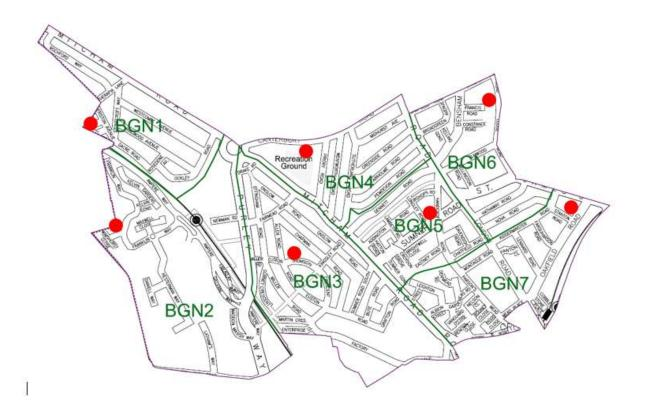
Recommendation:

No changes to the current arrangements are recommended.

Broad Green Ward

Current polling place and polling district Information.

BGN1 - Scout Hut, 1 Peppermint Close, Off Alfriston Ave, Croydon, CR0 3DX Number of properties 819 Total number of Electors 1744 Number of postal voters 301 BGN2 - Peppermint Children's Centre, Franklin Way, Valley Park, Croydon, CR0 4YD Number of properties 455 Total number of Electors 675 Number of postal voters 84 BGN3 - Kingsley Primary School, Thomson Crescent, Croydon, CR0 3JT Number of properties 1024 Total number of Electors 1846 Number of postal voters 238 BGN4 - Broad Green Library, 89 Canterbury Road, Croydon CR0 3HH Number of properties 1040 Total number of Electors 2005 Number of postal voters 351 BGN5 - Christchurch Centre, Sumner Road CR0 3LJ Number of properties 1546 Total number of Electors 2194 Number of postal voters 346 BGN6 - Elmwood Infants School, Nursery Annexe, Lodge Road, Croydon, CR0 2PL Number of properties 1428 Total number of Electors 2231 Number of postal voters 341 BGN7 - The Doyle Ante-Room, Croydon & District Masonic Hall, 73 Oakfield Road, Croydon, CR0 2UX Number of properties 1330 Total number of Electors 1943 Number of postal voters 286



The current division of the Ward is satisfactory. The electorates for each polling district are within the Electoral Commissions recommended number of electors per polling station and there is no over-whelming case for changing the boundaries so soon after the introduction of new ward and polling district boundaries in 2018.

Each polling place in the ward provides good facilities for voting, providing suitable access for voters including those with a disability.

Recommendation:

No changes to the current arrangements are recommended.

Coulsdon Town Ward

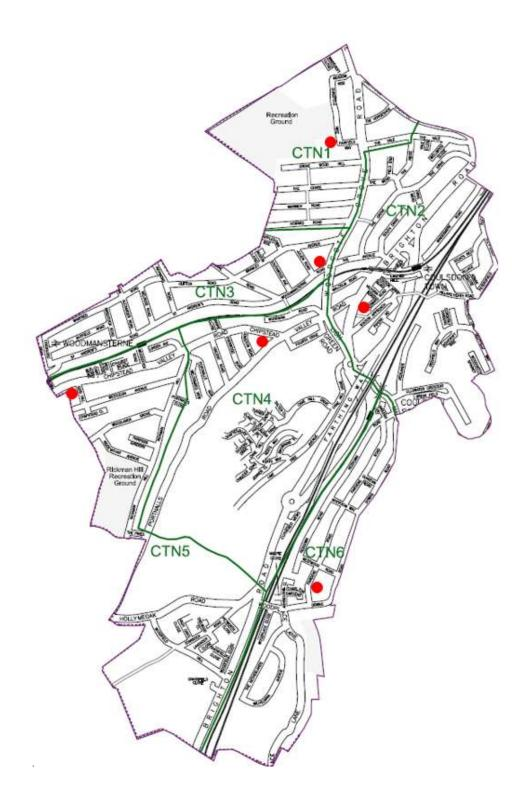
Number of postal voters

255

Current polling place and polling district Information.

CTN1 - Woodcote Primary School, The Nursery, Dunsfold Rise, Coulsdon, Surrey, CR5 2ED Number of properties 404 Total number of Electors 956 Number of postal voters 196 CTN2 - Coulsdon Library, Brighton Road, Coulsdon, CR5 2NH Number of properties 1488 Total number of Electors 2592 Number of postal voters 527 CTN3 - Committee Room, St Andrew's Church Hall, 4 Woodmansterne Road, Coulsdon, Surrey, CR5 2DD Number of properties 872 Total number of Electors 1849 Number of postal voters 378 CTN4 - St Aidan's Parish Centre, Chipstead Valley Road, Coulsdon, Surrey, CR5 3DD 1186 Number of properties Total number of Electors 1725 Number of postal voters 284 CTN5 - Chipstead Valley Primary School, Chipstead Valley Road, Coulsdon, Surrey, CR5 3BW Number of properties 951 Total number of Electors 1914 Number of postal voters 364 CTN6 - The Garage, 96 Fairdene Road, Coulsdon, Surrey, CR5 1RF Number of properties 686 Total number of Electors 1252

21



The current division of the Ward is satisfactory. The electorates for each polling district are within the Electoral Commissions recommended number of electors per polling station and there is no over-whelming case for changing the boundaries so soon after the introduction of new ward and polling district boundaries in 2018.

Each polling place in the ward provides good facilities for voting, providing suitable access for voters including those with a disability. While using The Garage, 96 Fairdene Road as the polling place for polling district CTN6 is not ideal, it is still a suitable venue and there is no alternative in the area.

Recommendation:

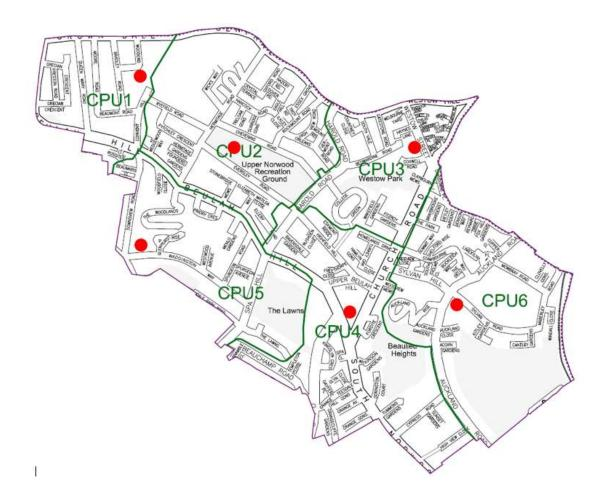
No changes to the current arrangements are recommended.

Crystal Palace & Upper Norwood Ward

Current polling place and polling district Information.

| CPU1 - St Joseph`s Junior S | School, Woodend, Upper Norwood, London, SE19 3NU |
|---|--|
| Number of properties | 807 |
| Total number of Electors | 1428 |
| Number of postal voters | 228 |
| CPU2 - The Chevening Hub Norwood, SE19 3TE Number of properties Total number of Electors Number of postal voters | o, (The Pavilion), Recreation Ground, Chevening Road, Upper 1280 2061 288 |
| CPU3 - Phoenix Community | Centre, 66 Westow Street, Upper Norwood, London, SE19 3AF |
| Number of properties | 1381 |
| Total number of Electors | 1910 |
| Number of postal voters | 277 |
| CPU4 - All Saints Church, B | eulah Hill, Upper Norwood, London, SE19 3LS |
| Number of properties | 1556 |
| Total number of Electors | 2385 |
| Number of postal voters | 444 |
| CPU5 - Downsview Methodi 3XH Number of properties Total number of Electors Number of postal voters | ist Church, Waddington Way, Upper Norwood, London, SE19 1556 2385 444 |
| CPU6 - St John`s Parish Ha | ll, Sylvan Road, Upper Norwood, London, SE19 2RX |
| Number of properties | 1582 |
| Total number of Electors | 2353 |

Total number of Electors2353Number of postal voters372



The current division of the Ward is satisfactory, with the exception of a number of properties located on Beulah Hill that appear to be in the incorrect polling district. The following addresses are all currently on the register in polling district CPU5 but are located within the existing CPU4 polling district:

- 1-7 Beulah Hill SE19 3LQ
- Cintra House 9 Beulah Hill SE19 3LY
- Scoresdale 13 Beulah Hill SE19 3LH
- Blenheim Court 17 Beulah Hill SE19 3LJ
- Windsor Court 19 Beulah Hill SE19 3LU
- 12 Beulah Hill SE19 3LL
- Ravensroost 27 Beulah Hill SE19 3LN

Around 200 electors are affected by this. Moving the properties and electors into the CPU4 polling district would cause total electorate for the district would be slightly higher than the Electoral Commission recommended electorate for polling stations (2,500) however there when postal voters are removed from the electorate total, it falls comfortably below this figure.

Other than this, the electorates for each polling district are within the Electoral Commissions recommended number of electors per polling station and there is no over-whelming case for changing the boundaries so soon after the introduction of new ward and polling district boundaries in 2018.

Each polling place in the ward provides good facilities for voting, providing suitable access for voters including those with a disability.

Recommendation:

Amend the electoral register to move the addresses listed above from CPU5 to CPU4 polling district. No other changes are recommended.

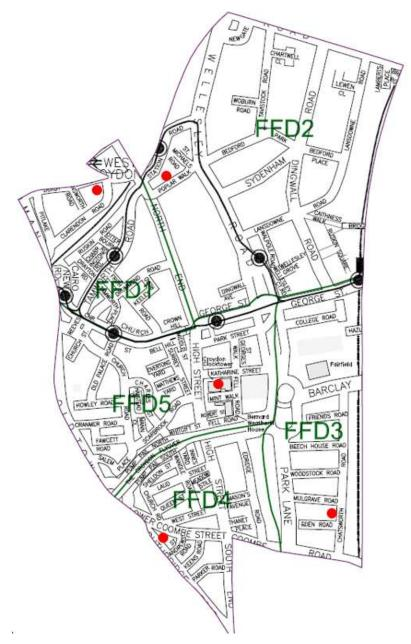
Revised Electorates:

CPU4 - All Saints Church, Beulah Hill, Upper Norwood, London, SE19 3LS
 2589
 CPU5 - Downsview Methodist Church, Waddington Way, Upper Norwood, London, SE19 3XH
 2181

Fairfield Ward

Current polling place and polling district Information.

| FFD1 - Church of God 7th D | ay, Derby Road, Croydon, CR0 3SE |
|--------------------------------------|---|
| Number of properties | 774 |
| Total number of Electors | 1078 |
| Number of postal voters | 157 |
| FFD2 - St Michael`s Parish (| Church Hall, Poplar Walk, Croydon, CR0 1UA |
| Number of properties | 3463 |
| Total number of Electors | 3615 |
| Number of postal voters | 593 |
| FFD3 - Spiritualist Church, C | Chatsworth Road, Croydon, CR0 1HE |
| Number of properties | 959 |
| Total number of Electors | 1101 |
| Number of postal voters | 257 |
| FFD4 - St Andrew's Commu | nity Hub, Southbridge Road, Croydon, CR0 1AG |
| Number of properties | 1537 |
| Total number of Electors | 1393 |
| Number of postal voters | 233 |
| FFD5 - The Clocktower, The 1NX | Lobby Area, Central Library, Katharine Street, Croydon, CR0 |
| Number of properties | 1305 |
| Total number of Electors | 1676 |
| Number of postal voters | 276 |



The current division of the Ward is satisfactory for FFD1, FFD3, FFD4 and FFD5 polling districts. The electorates for each of these polling districts are within the Electoral Commissions recommended number of electors per polling station and there is no over-whelming case for changing the boundaries for these so soon after the introduction of new ward and polling district boundaries in 2018.

Each polling place in the ward provides good facilities for voting, providing suitable access for voters including those with a disability.

Following the polling district review in 2017, the Council designated the Tamworth Hub as the polling place for polling district FFD1. Since that time it has been unavailable and Church of God 7th Day, Derby Road has been used as the polling station for the district. The Tamworth Hub is currently undergoing renovation. Once renovation work has been completed the venue will be assessed for its suitability as a polling place.

The current polling station electorate in polling district FFD2 is currently over 3,000 with the potential for a further increase due to future residential development. The recommendation is to split the existing polling district FFD2 and create a new FFD6 polling district with a new polling place east of Wellesley Road.

Recommendation:

Split the existing polling district FFD2 down the centre of Wellesley Road. All properties east of the new boundary to remain in FFD2 polling district. All properties west of the new boundary to be part of a new FFD6 polling district.

Amended FFD2 Polling District

This would include Bedford Park, Bedford Place, Caithness Walk, Lambert's Place, Lansdowne Road, Lewen Close, Saffron Central Square, St James's Road, Tavistoick Road, Wellesley Road (east side), Woburn Road.

| Number of properties | 2235 |
|--------------------------|------|
| Total number of Electors | 2424 |

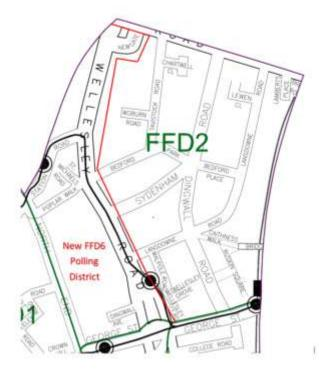
The polling place for the district to be located at a new venue on the east side of Wellesley Road. This could be Bedford Hall, 72-74 Wellesley Rd, Croydon CR0 2AR or another suitable alternative in the district.

New FFD6 Polling District

This would incorporate Dingwall Road, Newgate, North End, Poplar Walk, Station Road, Sydenham Road, Wellesley Road (west side).

| Number of properties | 1208 |
|--------------------------|------|
| Total number of Electors | 1202 |

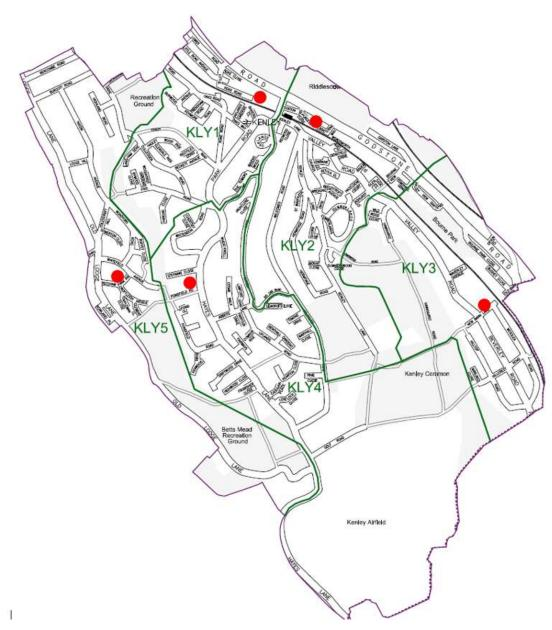
The polling place for the district to be located at St Michael's Parish Church Hall, Poplar Walk, Croydon, CR0 1UA.



Kenley Ward

Current polling place and polling district Information.

KLY1 – Kenley Harris Primary School, Little Roke Road, Kenley, Surrey, CR8 5NF Number of properties 939 Total number of Electors 1739 Number of postal voters 380 KLY2 - Kenley Memorial Hall, Godstone Road, Kenley, Surrey, CR8 5AB Number of properties 806 Total number of Electors 1435 Number of postal voters 293 KLY3 - Kenley Primary School, New Barn Lane, Whyteleafe, Surrey, CR3 0EX Number of properties 777 Total number of Electors 1510 Number of postal voters 247 KLY4 - Hayes Primary School, Hayes Lane, Kenley, Surrey, CR8 5JN Number of properties 658 Total number of Electors 1387 Number of postal voters 341 KLY5 - Baptist Church Hall, Reedham Park Avenue, Kenley, Surrey, CR8 4BQ Number of properties 891 Total number of Electors 1791 315 Number of postal voters



In the current division of the size of the electorates for each polling districts are within the Electoral Commissions recommended number of electors per polling station. However there is a good case for part of the KLY1 polling district to be incorporated into the KLY4 polling district. The geography of the ward means that the polling station for KLY1 at Kenley Harris Primary School, Little Roke Road is at the bottom of a hill, with a significant part of the polling district at the top. This problem is exacerbated by the fact that there are no suitable footpaths down the hill, with pedestrians required to walk in the road.

There are also a small number of properties - Pine Croft 61 Welcomes Road CR8 5HA and 64-68 Welcomes Road CR8 5HD that are currently in KLY4 on the electoral register but are located in the KLY2 polling district.

Each polling place in the ward provides good facilities for voting, providing suitable access for voters including those with a disability.

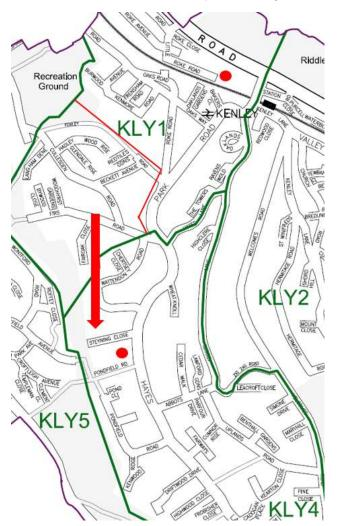
Recommendations:

Move the streets in KLY1 polling district that are located at the top of the hill from KLY1 polling district to KLY4 polling district so that the electors can vote at Hayes Primary School, Hayes Lane which is located a little further along the ridge of the hill.

Streets to be moved:

Beckett Avenue, Bywood Close, Cullesden Road, Fairoak Close, Firs Road, Foxley Road, Glendale Rise, Hadley Wood Rise, Langham Dene, Redtiles Gardens, Woodhyrst Gardens.

421 electors will be affected by the change.



Move the 4 properties in Welcome Road that are in KLY4 in error to KLY2.

Revised Electorates:

KLY1 - Harris Primary School, Little Roke Road, Kenley, Surrey, CR8 5NF 1306

KLY2 - Kenley Memorial Hall, Godstone Road, Kenley, Surrey, CR8 5AB 1445

KLY4 - Hayes Primary School, Hayes Lane, Kenley, Surrey, CR8 5JN 1798

New Addington North Ward

Current polling place and polling district Information.

NAN1 - Fieldway Community Centre, Fieldway, New Addington, Croydon, CR0 3DZNumber of properties1209Total number of Electors2216Number of postal voters258

NAN2 - Early Years Centre, Castle Hill Academy, Dunley Drive, New Addington, Croydon, CR0 0RJ

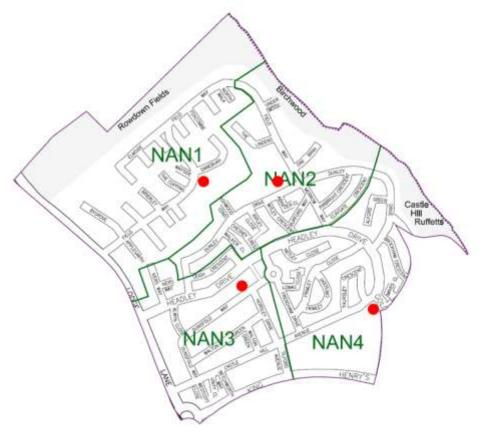
| Number of properties | 768 |
|--------------------------|------|
| Total number of Electors | 1516 |
| Number of postal voters | 234 |

NAN3 - Temporary Polling Station, 193 Dunsfold Way, Croydon, CR0 0TR

| Number of properties | 1032 |
|--------------------------|------|
| Total number of Electors | 1771 |
| Number of postal voters | 282 |

NAN4 - Goldcrest Community Centre, Goldcrest Way, Croydon, CR0 0PL

| Number of properties | 854 |
|--------------------------|------|
| Total number of Electors | 1536 |
| Number of postal voters | 196 |



The current division of the Ward is satisfactory, with the exception of a number of properties located on Lodge Lane which are in the incorrect polling district. The following addresses are all currently on the register in polling district NAN1 but are located in polling district NAN3.

201-257 Lodge Lane CR0 0QA

259-311 Lodge Lane CR0 0QB

313-359 Lodge Lane CR0 0QD

104 electors would be affected by the change.

Other than this, the electorates for each polling district are within the Electoral Commissions recommended number of electors per polling station and there is no over-whelming case for changing the boundaries so soon after the introduction of new ward and polling district boundaries in 2018.

Each polling place in the ward provides good facilities for voting, providing suitable access for voters including those with a disability.

Recommendation:

Amend the electoral register to move the addresses listed above from NAN1 to NAN3 polling district. No other changes are recommended.

Revised Electorates:

NAN1 - Fieldway Community Centre, Fieldway, New Addington, Croydon, CR0 3DZ 1105

NAN3 - Temporary Polling Station, 193 Dunsfold Way, Croydon, CR0 0TR 1137

New Addington South Ward

Current polling place and polling district Information.

NAS1 - Addington Community Association, Central Parade, New Addington, Croydon, CR0 0JB

| Number of properties | 1289 |
|--------------------------|------|
| Total number of Electors | 2402 |
| Number of postal voters | 433 |

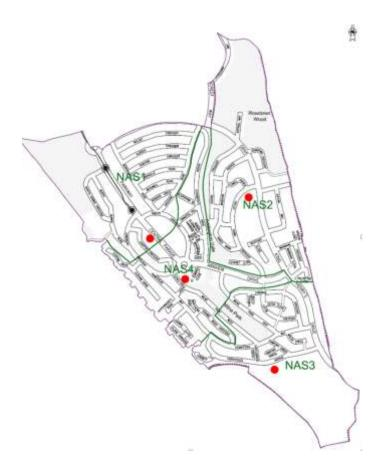
NAS2 - Learning Tree Nursery, Rowdown Primary School, Calley Down Crescent, NewAddington, Croydon, CR0 0EGNumber of properties894Total number of Electors1696Number of postal voters270

NAS3 - Fairchildes Primary School, Nursery, Fairchildes Avenue, New Addington, Croydon, CR0 0AH

| Number of properties | 838 |
|--------------------------|------|
| Total number of Electors | 1591 |
| Number of postal voters | 226 |

NAS4 - St Edward`s Church Hall, Cleves Crescent, New Addington, Croydon, CR0 0DL

| Number of properties | 1270 |
|--------------------------|------|
| Total number of Electors | 2201 |
| Number of postal voters | 286 |



The current division of the Ward is satisfactory. The electorates for each polling districts are within the Electoral Commissions recommended number of electors per polling station and there is no over-whelming case for changing the boundaries so soon after the introduction of new ward and polling district boundaries in 2018.

Each polling station in the ward provides good facilities for voting, providing suitable access for voters including those with a disability. However the Polling Place for Polling District NAS1, Addington Community Association, Central Parade is due to be demolished on completion of the new Leisure Centre which will be located at the rear of the building.

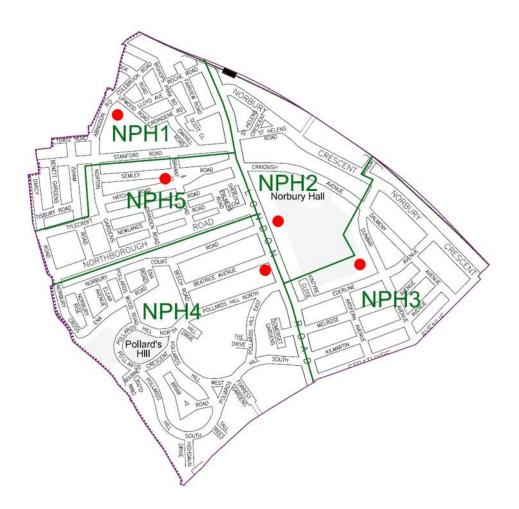
Recommendation:

Continue with the existing arrangements until the Addington Community Association is no longer available. Then move the polling place for NAS polling district to the new Leisure Centre building.

Norbury & Pollards Hill Ward

Current polling place and polling district Information.

| NPH1 - Norbury Manor Prim | ary School, Abingdon Road, Norbury, London, SW16 5QR |
|---|---|
| Number of properties | 839 |
| Total number of Electors | 1593 |
| Number of postal voters | 273 |
| NPH2 - British Legion Memo | orial Hall, 1268A London Road, Norbury, London, SW16 4EJ |
| Number of properties | 910 |
| Total number of Electors | 1295 |
| Number of postal voters | 190 |
| NPH3 - Norbury Park Lawn ⁻ | Tennis Club, 55 Ederline Avenue, Norbury, London SW16 4RZ |
| Number of properties | 916 |
| Total number of Electors | 1779 |
| Number of postal voters | 230 |
| NPH4 - Norbury Library, Beatrice Avenue Entrance, Norbury, London, SW16 4UWNumber of properties1046Total number of Electors2145Number of postal voters328 | |
| NPH5 - Norbury Baptist Chu | rch, Semley Road, Norbury, London, SW16 4PS |
| Number of properties | 1102 |
| Total number of Electors | 1830 |
| Number of postal voters | 220 |



The current division of the Ward is satisfactory. The electorates for each polling districts are within the Electoral Commissions recommended number of electors per polling station and there is no over-whelming case for changing the boundaries so soon after the introduction of new ward and polling district boundaries in 2018.

Each polling station in the ward provides good facilities for voting, providing suitable access for voters including those with a disability.

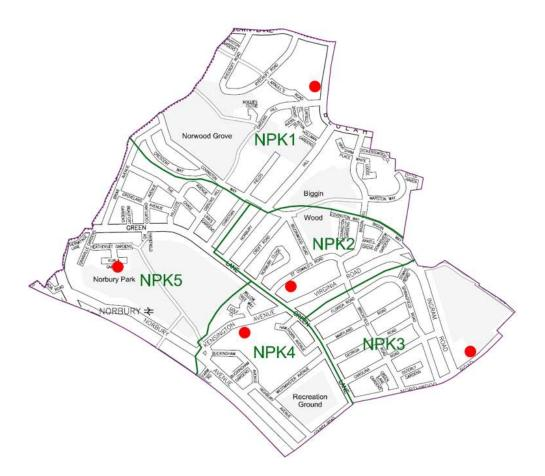
Recommendation:

Norbury Park Ward

Current polling place and polling district Information.

| NPK1 - St Joseph's College, Number of properties Total number of Electors Number of postal voters | 405 Beulah Hill, Upper Norwood, London, SE19 3HL 779 1448 284 | |
|---|--|--|
| NPK2 - St Oswald`s Church Number of properties Total number of Electors Number of postal voters | Hall, St Oswald`s Road, Norbury, London, SW16 3SB 588 1335 198 | |
| NPK3 - David Livingstone Sc Number of properties Total number of Electors Number of postal voters | thool, Northwood Road, Thornton Heath, Surrey, CR7 8HX 751 1625 268 | |
| NPK4 - Kensington Avenue Primary School, Kensington Avenue, Thornton Heath, Surrey, CR7 8BT | | |
| Number of properties | 624 | |
| Total number of Electors | 1382 | |
| Number of postal voters | 166 | |
| NPK5 - Residents` Common | Room, Sheltered Housing, Kuala Gardens, Norbury, London, | |

NPK5 - Residents` Common Room, Sheltered Housing, Kuala Gardens, Norbury, London,SW16 3LQNumber of properties974Total number of Electors1944Number of postal voters305



The current division of the Ward is satisfactory, with the exception of a number of properties located on Gibson's Hill which are in the incorrect polling district. 48-84 Gibson's Hill are all currently on the register in polling district NPK5 but are located in NPK1 polling district. 127 electors are affected by this.

Other than this, the electorates for each polling districts are within the Electoral Commissions recommended number of electors per polling station and there is no overwhelming case for changing the boundaries so soon after the introduction of new ward and polling district boundaries in 2018.

Each polling place in the ward provides good facilities for voting, providing suitable access for voters including those with a disability.

Recommendation:

Amend the electoral register to move the addresses listed above from NPK5 to NPK1 polling district. No other changes are recommended.

Revised Electorates:

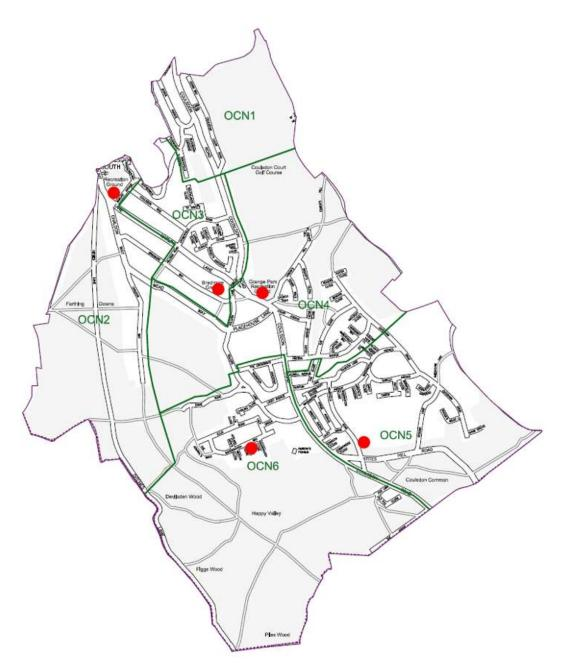
NPK1 - St Joseph`s College, 405 Beulah Hill, Upper Norwood, London, SE19 3HL 1487

NPK5 - Residents` Common Room, Sheltered Housing, Kuala Gardens, Norbury, London, SW16 3LQ 1905

Old Coulsdon Ward

Current polling place and polling district Information.

OCN1 - Bradmore Green Library, Bradmore Way, Coulsdon, CR5 1PE Number of properties 322 Total number of Electors 638 Number of postal voters 136 OCN2 - Poppy Cafe, Coulsdon Memorial Ground, Marlpit Lane, Coulsdon, Surrey, CR5 2HE Number of properties 447 Total number of Electors 913 Number of postal voters 184 OCN3 - Bradmore Green Library, Bradmore Way, Coulsdon, CR5 1PE Number of properties 600 Total number of Electors 1191 Number of postal voters 249 **OCN4** - Old Coulsdon Centre for the Retired, Grange Park, Coulsdon Road, Coulsdon, Surrey, CR5 1EH Number of properties 849 Total number of Electors 1654 Number of postal voters 308 OCN5 - Oasis Coulsdon, Homefield Road, Coulsdon, CR5 1ES Number of properties 955 Total number of Electors 1804 Number of postal voters 371 **OCN6** - Residents Meeting Room, Temporary Unit, Goodenough Close, Coulsdon Number of properties 791 Total number of Electors 1361 Number of postal voters 235



The current division of the Ward is satisfactory for OCN2, OCN4, OCN5 and OCN6 polling districts. The electorates for each of these polling districts are within the Electoral Commissions recommended number of electors per polling station and there is no over-whelming case for changing the boundaries for these so soon after the introduction of new ward and polling district boundaries in 2018.

Each polling place in the ward provides good facilities for voting, providing suitable access for voters including those with a disability.

The polling stations for OCN1 and OCN2 polling districts are currently both located in the same polling place, Bradmore Green Library, Bradmore Way as there are no suitable polling places in the OC1 polling district. While the venue is suitable for a single polling station, the layout means that fitting two polling stations into the polling place is very tight.

As the electorates in both polling districts are relatively small, OCN1 - 638 and OCN3 - 1191, the two districts could be merged with a single Polling Station

Recommendation:

Merge OCN1 and OCN3 polling district – as polling district OCN1. OCN6 polling district renamed as polling district OCN3.

Park Hill & Whitgift Ward

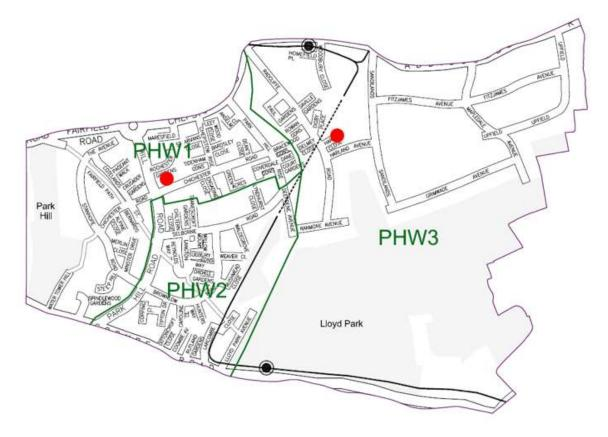
Current polling place and polling district Information.

PHW1 - Main Hall, St Matthew's Church, Chichester Road, Park Hill, Croydon, CR0 5NQNumber of properties1480Total number of Electors2058Number of postal voters437

PHW2 - St Matthew's Church, Main Hall, Chichester Road, Park Hill, Croydon, CR0 5NQNumber of properties477Total number of Electors910Number of postal voters223

PHW3 - Guides HQ, Radcliffe Centre, 11 Harding Close, Croydon, CR0 5QZ

| Number of properties | 635 |
|--------------------------|------|
| Total number of Electors | 1327 |
| Number of postal voters | 275 |



Summary of current arrangements and recommendations:

The current division of the Ward is satisfactory. The electorates for each polling districts are within the Electoral Commissions recommended number of electors per polling station and there is no over-whelming case for changing the boundaries so soon after the introduction of new ward and polling district boundaries in 2018.

In the 2017 polling district review Archbishop Tenison's CE School, Selborne Road was designated as the polling place for PHW2 polling district. However, the previous arrangements that allowed for the school to remain open while a polling place was located there are no longer possible. To avoid the disruption that shutting a secondary school would cause, particularly when elections fall close to exams, it was decided that the polling station for PHW2 would be located in the polling place for PHW1 district, the Main Hall, St Matthew's Church, Chichester Road which is one street away from Archbishop Tenison's CE School. The venue can comfortably accommodate two polling stations.

Each polling place in the ward provides good facilities for voting, providing suitable access for voters including those with a disability.

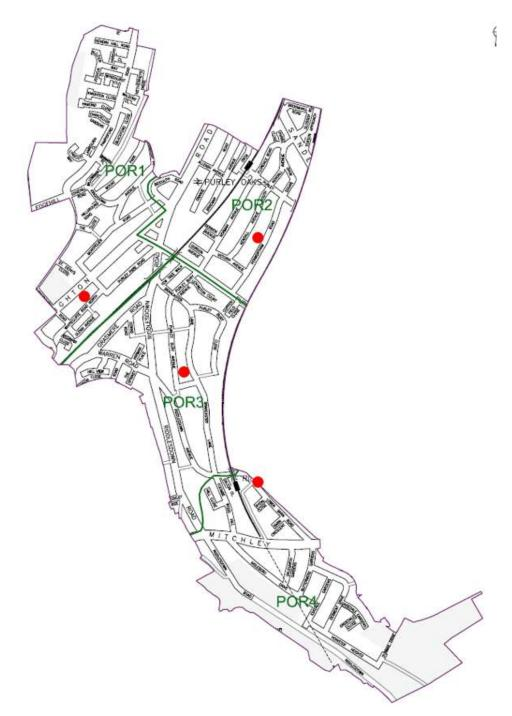
Recommendation:

Formalise the arrangement that the Main Hall, St Matthew's Church, Chichester Road, Park Hill, Croydon, CR0 5NQ is the Polling Place for Polling District PHW2.

Purley Oaks & Riddlesdown Ward

Current polling place and polling district Information.

POR1 - Christ Church Hall, Brighton Road, Purley, Surrey, CR8 2BN Number of properties 1475 Total number of Electors 2472 Number of postal voters 400 POR2 - Sanderstead Lawn Tennis Club, Penwortham Road, Sanderstead, CR2 0QS Number of properties 1366 Total number of Electors 2327 Number of postal voters 429 POR3 - Purley Bury Tennis Club, 53 Purley Bury Avenue, Purley, Surrey, CR8 1JF Number of properties 795 Total number of Electors 1697 Number of postal voters 290 POR4 - Riddlesdown Lawn Tennis Club, 102 Lower Barn Road, Purley, CR8 1HQ Number of properties 593 Total number of Electors 1232 Number of postal voters 219



The current division of the Ward is satisfactory, with the exception of some properties which are in the incorrect polling districts.

3-17 Riddlesdown Road, CR8 1DG are currently on the electoral register in POR3 polling district but are located in polling district POR1. The polling place for POR1, Christ Church Hall, Brighton Road, Purley, Surrey, CR8 2BN, is closer and should be more convenient for the electors. 16 electors affected by this.

632-694 Brighton Road, CR8 2BB and 592-626 Brighton Road, are currently on the electoral register in polling district POR2 but are located in polling district POR1. The polling place for POR1, Christ Church Hall, Brighton Road, Purley, Surrey, CR8 2BN, is closer and should be more convenient for the electors. 76 electors affected by this.

Other than this, the electorates for each polling districts are within the Electoral Commissions recommended number of electors per polling station and there is no overwhelming case for changing the boundaries so soon after the introduction of new ward and polling district boundaries in 2018.

Each polling place in the ward provides good facilities for voting, providing suitable access for voters including those with a disability.

Recommendation:

Amend the electoral register to move the addresses listed above from POR3 and POR2 to POR1 polling district. No other changes are recommended.

Revised Electorates:

POR1 - Christ Church Hall, Brighton Road, Purley, Surrey, CR8 2BN 2564

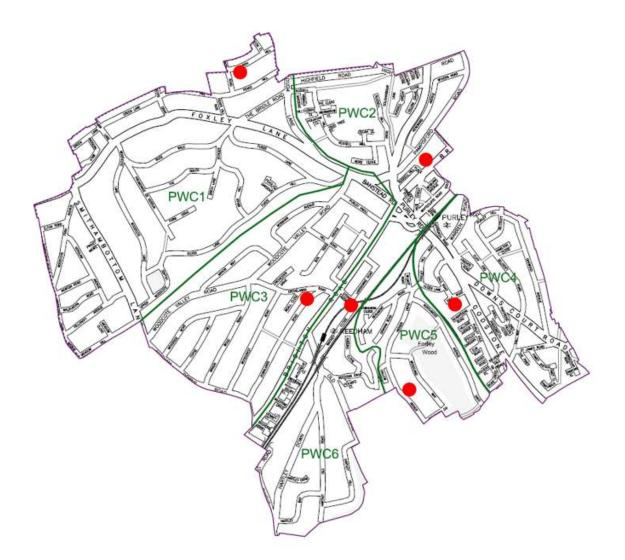
POR2 - Sanderstead Lawn Tennis Club, Penwortham Road, Sanderstead, CR2 0QS 2251

POR3 - Purley Bury Tennis Club, 53 Purley Bury Avenue, Purley, Surrey, CR8 1JF 1681

Purley & Woodcote Ward

Current polling place and polling district Information.

PWC1 - St Marks Church Hall, Church Road, Purley, Surrey, CR8 3QQ Number of properties 1029 Total number of Electors 2275 Number of postal voters 514 PWC2 - Purley URC - Room 1, Purley United Reformed Church, 906 Brighton Road, Purley, Surrey, CR8 2LN Number of properties 1376 Total number of Electors 2007 Number of postal voters 424 PWC3 - Church Annexe, St Swithun's Parish Church, Entrances Downland Road or Grovelands Road, Purley, Surrey, CR8 4LA Number of properties 1118 Total number of Electors 2299 Number of postal voters 512 PWC4 - Club Room - St John the Baptist Church, Dale Road, Purley, Surrey, CR8 2EF Number of properties 1425 Total number of Electors 2512 Number of postal voters 518 PWC5 - St Barnabas Church, 69 Higher Drive, Purley, Surrey, CR8 2HR Number of properties 481 Total number of Electors 941 Number of postal voters 196 PWC6 - The Dorothy Mortby Centre, 119 Lansdowne Road, Purley, Surrey, CR8 2PE Number of properties 1313 Total number of Electors 2148 Number of postal voters 464



The current division of the Ward is satisfactory. The electorates for each polling districts are within the Electoral Commissions recommended number of electors per polling station and there is no over-whelming case for changing the boundaries so soon after the introduction of new ward and polling district boundaries in 2018.

Each polling place in the ward provides good facilities for voting, providing suitable access for voters including those with a disability.

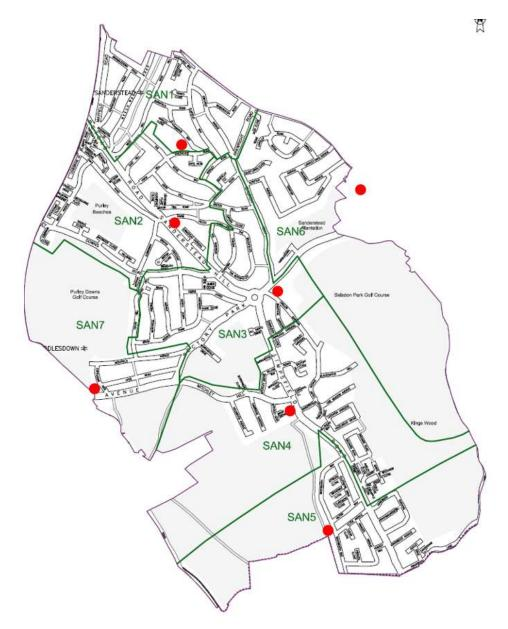
Recommendation:

Sanderstead Ward

Current polling place and polling district Information.

| SAN1 - Ridgeway Primary S Number of properties Total number of Electors Number of postal voters | chool, Southcote Road, Sanderstead, Surrey, CR2 0EQ 965 1805 410 | |
|--|---|--|
| SAN2 - Church Parlour, San Croydon, Surrey, CR2 0HB Number of properties Total number of Electors Number of postal voters | derstead United Reformed Church, Sanderstead Hill, South 1002 1981 406 | |
| SAN3 - All Saints Church Ha Number of properties Total number of Electors Number of postal voters | III, Onslow Gardens, Sanderstead, Surrey, CR2 9AB 1018 2048 410 | |
| SAN4 - Sanderstead Method Number of properties Total number of Electors Number of postal voters | list Church, Limpsfield Road, Sanderstead, Surrey, CR2 9DA 1059 2027 341 | |
| SAN5 - St Antony`s Church Hall, Wentworth Way, South Croydon, CR2 9ETNumber of properties958Total number of Electors1902Number of postal voters294 | | |
| SAN6 - St John`s Scout Hut, Croydon, CR2 8DD Number of properties Total number of Electors Number of postal voters | Rear St John`s Church Hall, Upper Selsdon Road, South 594 1216 284 | |
| SAN7 - St Edmund's Church | Hall, Mitchley Avenue, Purley, CR2 9HL | |

| Number of properties | 428 |
|--------------------------|-----|
| Total number of Electors | 917 |
| Number of postal voters | 159 |



The current division of the Ward is satisfactory. The electorates for each polling districts are within the Electoral Commissions recommended number of electors per polling station and there is no over-whelming case for changing the boundaries so soon after the introduction of new ward and polling district boundaries in 2018.

Each polling place in the ward provides good facilities for voting, providing suitable access for voters including those with a disability.

Recommendation:

Selhurst Ward

Current polling place and polling district Information.

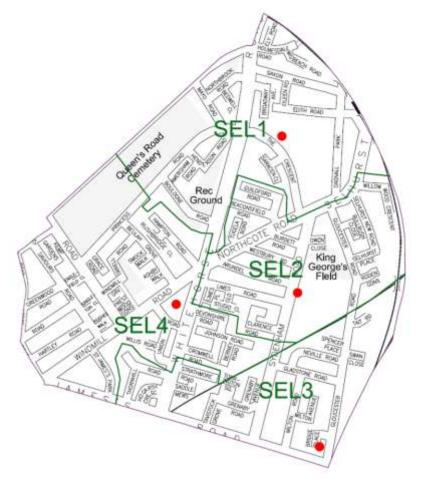
SEL1 - The Crescent Primary School, Whitehorse Road Entrance, The Crescent, CR0 2HNNumber of properties1309Total number of Electors1827Number of postal voters261

SEL2 - Broadmead Junior School, Sydenham Road, Croydon, CR0 2EANumber of properties1204Total number of Electors1935Number of postal voters280

SEL3 - Bridge Place Community Centre, Bridge Place, Croydon, Surrey, CR0 2BBNumber of properties1162Total number of Electors1564Number of postal voters253

SEL4 - Whitehorse Resource Base, 89 Whitehorse Road, Croydon, CR0 2JJ

| Number of properties | 1582 |
|--------------------------|------|
| Total number of Electors | 2565 |
| Number of postal voters | 377 |



The current division of the Ward is satisfactory, with the exception of a small number of properties which are in the incorrect polling district.

1 – 29 Selhurst Road SE25 are all currently on the electoral register in polling district SEL2 but they are located in polling district SEL1. 26 electors affected by this.

Other than this, the electorates for each polling district are within the Electoral Commissions recommended number of electors per polling station and there is no over-whelming case for changing the boundaries so soon after the introduction of new ward and polling district boundaries in 2018.

Each polling place in the ward provides good facilities for voting, providing suitable access for voters including those with a disability.

Recommendation:

Amend the electoral register to move the addresses listed above from SEL2 to SEL1 polling district. No other changes are recommended.

Revised Electorates:

SEL1 - The Crescent Primary School, Whitehorse Road Entrance, The Crescent, CR0 2HN 1853

SEL2 - Broadmead Junior School, Sydenham Road, Croydon, CR0 2EA 1914

Selsdon & Addington Village Ward

Current polling place and polling district Information.

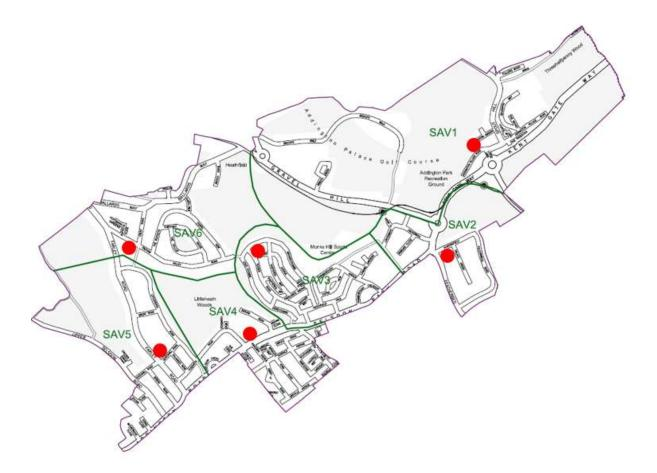
SAV1 - St Mary's Church Hall, Addington Village Road, Croydon, CR0 5AS Number of properties 352 Total number of Electors 703 Number of postal voters 139
SAV2 - Addington Methodist Church, On the corner of Huntingfield & Featherbed Lane, Croydon, CR0 9BA Number of properties 393 Total number of Electors 797 Number of postal voters 114

| SAV3 - St Francis Church, T | edder Road, Monks Hill, Croydon, CR2 8AH |
|-----------------------------|--|
| Number of properties | 935 |
| Total number of Electors | 1774 |
| Number of postal voters | 260 |

SAV4 - Selsdon Primary School Nursery Block, Addington Road, South Croydon, CR2 8LQNumber of properties853Total number of Electors1633Number of postal voters325

SAV5 - St Columba`s Catholic Church Hall, Queenhill Road, South Croydon, CR2 8DWNumber of properties765Total number of Electors1558Number of postal voters260

SAV6 - The Garage, 104 Croham Valley Road, South Croydon, CR2 7JDNumber of properties670Total number of Electors1410Number of postal voters271



The current division of the Ward is satisfactory, with the exception of a small number of properties which are in the incorrect polling district.

105-117 Selsdon Park Road, CR2 8JJ are currently on the electoral register in SAV2 polling district, but are located in polling district SAV3. 16 electors affected by this.

Other than this, the electorates for each polling district are within the Electoral Commissions recommended number of electors per polling station and there is no over-whelming case for changing the boundaries so soon after the introduction of new ward and polling district boundaries in 2018.

Each polling station in the ward provides good facilities for voting, providing suitable access for voters including those with a disability.

Recommendation:

Amend the electoral register to move the addresses listed above from SAV2 to SAV3 polling district. No other changes are recommended.

Revised Electorates:

SAV2 - Addington Methodist Church, On the corner of Huntingfield & Featherbed Lane, Croydon, CR0 9BA 781

SAV3 - St Francis Church, Tedder Road, Monks Hill, Croydon, CR2 8AH 1790

Selsdon Vale & Forestdale Ward

Current polling place and polling district Information.

SVF1 - Selsdon Hall (entrance on Old Farleigh Rd), 132 Addington Road, South Croydon, CR2 8LA

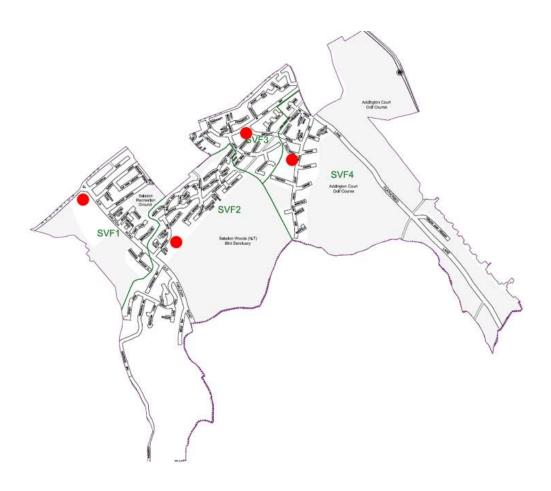
| Number of properties | 683 |
|--------------------------|------|
| Total number of Electors | 1367 |
| Number of postal voters | 214 |

SVF2 - Greenvale Primary School, Sandpiper Road, South Croydon, CR2 8PRNumber of properties969Total number of Electors1914Number of postal voters355

| SVF3 - Forestdale Forum, | Bardolph Avenue, Forestdale, Croydon, CR0 9BG |
|--------------------------|---|
| Number of properties | 1620 |
| Total number of Electors | 2340 |
| Number of postal voters | 430 |

SVF4 - Courtwood Primary School, Courtwood Lane, Croydon, CR0 9HXNumber of properties963Total number of Electors1713

Number of postal voters 278



The current division of the Ward is satisfactory. The electorates for each polling districts are within the Electoral Commissions recommended number of electors per polling station and there is no over-whelming case for changing the boundaries so soon after the introduction of new ward and polling district boundaries in 2018.

Each polling place in the ward provides good facilities for voting, providing suitable access for voters including those with a disability.

Recommendation:

Shirley North Ward

Current polling place and polling district Information.

SHN1 - Oasis Academy Shirley Park Primary, Dining Room, Longhurst Road Entrance,

| 893 |
|------|
| 1737 |
| 260 |
| |

SHN2 - Longheath Community Care and Church Centre, 49a Longheath Gardens, Croydon, CR0 7TD

| Number of properties | 406 |
|--------------------------|-----|
| Total number of Electors | 648 |
| Number of postal voters | 108 |

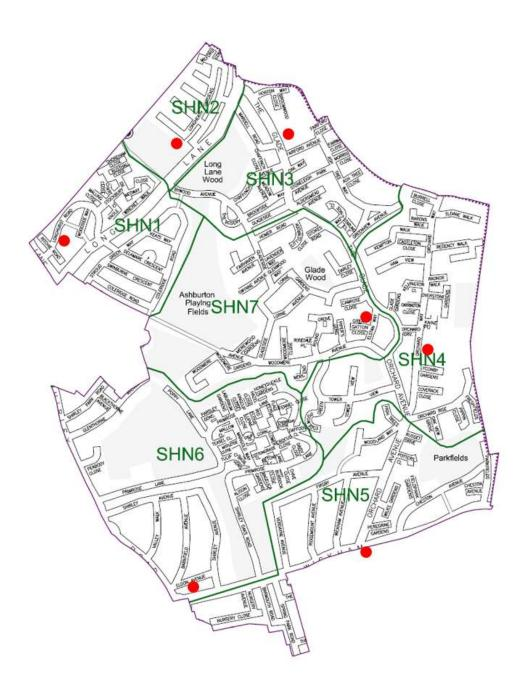
| SHN3 - Monks Orchard Primary School, The Glade, Croydon, CR0 7UF | | |
|--|------|--|
| Number of properties | 811 | |
| Total number of Electors | 1657 | |
| Number of postal voters | 269 | |

| SHN4 - Orchard Way Primar | y School, Orchard Way, Croydon, CR0 7NJ |
|---------------------------|---|
| Number of properties | 1284 |
| Total number of Electors | 2237 |
| Number of postal voters | 396 |

| SHN5 - Shirley Library, Wick | ham Road/Hartland Way, Croydon, CR0 8BH |
|------------------------------|---|
| Number of properties | 999 |
| Total number of Electors | 1804 |
| Number of postal voters | 358 |

| SHN6 - Shirley Methodist Ch | nurch, The Corner Room, Eldon Avenue, Croydon, CR0 8SD |
|-----------------------------|--|
| Number of properties | 1057 |
| Total number of Electors | 1965 |
| Number of postal voters | 349 |

SHN7 - St George's Church Hall, Elstan Way, Croydon, CR0 7PRNumber of properties693Total number of Electors1397Number of postal voters244



The current division of the Ward is satisfactory. The electorates for each polling districts are within the Electoral Commissions recommended number of electors per polling station and there is no over-whelming case for changing the boundaries so soon after the introduction of new ward and polling district boundaries in 2018.

Each polling place in the ward provides good facilities for voting, providing suitable access for voters including those with a disability.

Recommendation:

Shirley South Ward

Current polling place and polling district Information.

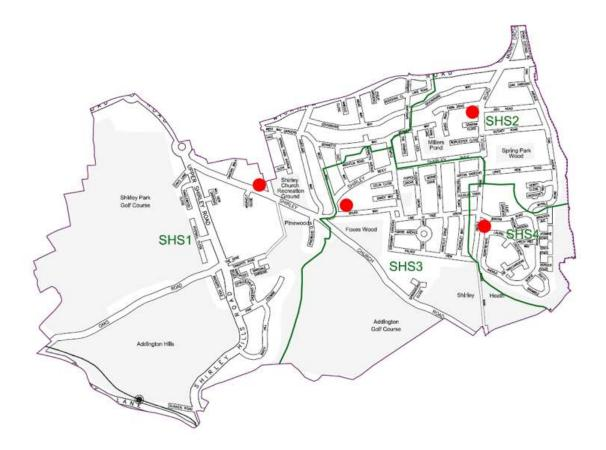
SHS1 - Church Hall - St John's, St John the Evangelist, Spring Park Road, Croydon, CR0 5ED

| Number of properties | 1135 |
|--------------------------|------|
| Total number of Electors | 2355 |
| Number of postal voters | 573 |

SHS2 - All Saints Church Hall, Bridle Road, Shirley, Croydon, CR0 8HDNumber of properties940Total number of Electors1919Number of postal voters325

SHS3 - Harris Benson Primary School, West Way, Shirley, Croydon, CR0 8RQNumber of properties835Total number of Electors1876Number of postal voters328

SHS4 - Shirley Community Centre, Shrublands Avenue, Shirley, Croydon, CR0 8JANumber of properties1135Total number of Electors2026Number of postal voters293



The current division of the Ward is satisfactory, with the exception of a small number of properties which are in the incorrect polling district.

29-57 Lime Tree Grove and 42-62 Lime Tree Grove are on the electoral register in SHS4 polling district but they should be in polling district SHS3. 61 electors affected by this.

Other than this, the electorates for each polling district are within the Electoral Commissions recommended number of electors per polling station and there is no over-whelming case for changing the boundaries so soon after the introduction of new ward and polling district boundaries in 2018.

Each polling place in the ward provides good facilities for voting, providing suitable access for voters including those with a disability.

Recommendation:

Amend the electoral register to move the addresses listed above from SHS4 to SHS3 polling district. No other changes are recommended.

Revised Electorates:

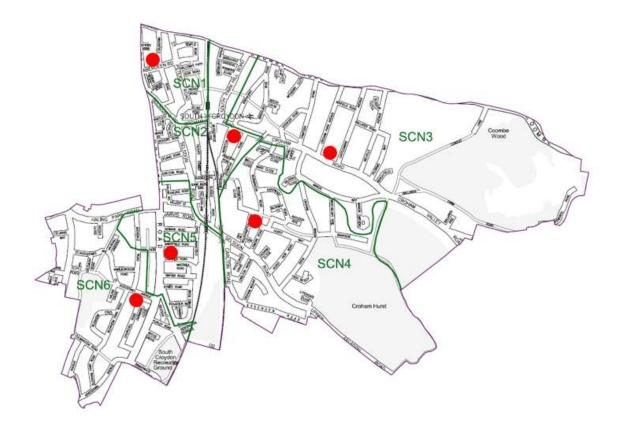
SHS3 - Harris Benson Primary School, West Way, Shirley, Croydon, CR0 8RQ 1937

SHS4 - Shirley Community Centre, Shrublands Avenue, Shirley, Croydon, CR0 8JA 1965

South Croydon Ward

Current Polling Station and Polling District Information.

| SCN1 - South Croydon Unite | ed Reformed, Church Hall, Heathfield Road, Croydon, CR0 1EY |
|------------------------------------|---|
| Number of properties | 1013 |
| Total number of Electors | 1331 |
| Number of postal voters | 212 |
| SCN2 - Croham Road Baptis | st Church, 52 Croham Road, South Croydon, CR2 7BA |
| Number of properties | 1510 |
| Total number of Electors | 2083 |
| Number of postal voters | 316 |
| SCN3 - St Paul's United Ref | formed Church, Youth Room, Croham Park Avenue & Croham |
| Rd, South Croydon, CR2 7H | N |
| Number of properties | 1418 |
| Total number of Electors | 2206 |
| Number of postal voters | 433 |
| SCN4 - Room G4 Emmanue | l Centre, Rockhampton Road, South Croydon, CR2 7AQ |
| Number of properties | 1044 |
| Total number of Electors | 1822 |
| Number of postal voters | 333 |
| SCN5 - Baptist Church Hall, | 215 Brighton Road, South Croydon, CR2 6EJ |
| Number of properties | 1126 |
| Total number of Electors | 1685 |
| Number of postal voters | 231 |
| SCN6 - St Augustine`s Chur | ch Centre, St Augustine`s Avenue, South Croydon, CR2 6BA |
| Number of properties | 1760 |
| Total number of Electors | 2611 |
| Number of postal voters | 421 |



The current division of the Ward is satisfactory. The electorates for each polling districts are within the Electoral Commissions recommended number of electors per polling station and there is no over-whelming case for changing the boundaries so soon after the introduction of new ward and polling district boundaries in 2018.

Each polling place in the ward provides good facilities for voting, providing suitable access for voters including those with a disability.

Recommendation:

South Norwood Ward

Current Polling Station and Polling District Information.

SND1 - Waterside Centre, 26 Avenue Road, South Norwood, London, SE25 4DXNumber of properties1145Total number of Electors1963Number of postal voters279

SND2 - Church Hall adjacent to St Mark's School, St Mark's School, Albert Road, South
Norwood, London, SE25 4JE
Number of properties1411
1954Total number of Electors1954
294

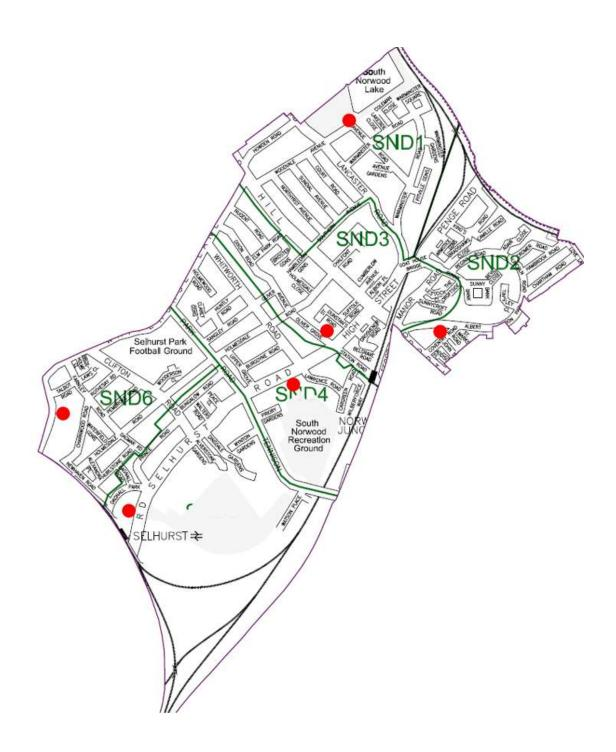
SND3 - The Polish Community Centre, 6 Oliver Grove, South Norwood, London, SE25 6EJNumber of properties1555Total number of Electors2115Number of postal voters312

SND4 - Holy Innocents` Church Hall, Selhurst Road, South Norwood, London, SE25 6XXNumber of properties1377Total number of Electors1942Number of postal voters323

SND5 - Croydon Seventh Day Adventist, Church Hall, Selhurst Road, South Norwood,
London, SE25 6LHNumber of properties1227Total number of Electors1877Number of postal voters257

SND6 - Whitehorse Manor Junior School, Whitehorse Road, Thornton Heath, Surrey, CR7 8SB

| Number of properties | 804 |
|--------------------------|------|
| Total number of Electors | 1347 |
| Number of postal voters | 199 |



The current division of the Ward is satisfactory, with the exception of a small number of properties which are in the incorrect polling district.

23 - 135 Clifton Road SE25 are currently on the electoral register in SND5 polling district, but they should be in polling district SND6. 116 electors are affected by this.

Other than this, the electorates for each polling district are within the Electoral Commissions recommended number of electors per polling station and there is no over-whelming case for changing the boundaries so soon after the introduction of new ward and polling district boundaries in 2018.

Each polling place in the ward provides good facilities for voting, providing suitable access for voters including those with a disability.

Recommendation:

Amend the electoral register to move the addresses listed above from SND5 to SND6 polling district. No other changes are recommended.

Revised Electorates:

SND5 - Croydon Seventh Day Adventist, Church Hall, Selhurst Road, South Norwood, London, SE25 6LH

1761

SND6 - Whitehorse Manor Junior School, Whitehorse Road, Thornton Heath, Surrey, CR7 8SB

1463

Thornton Heath Ward

Current Polling Station and Polling District Information

TNH1 - Southside Baptist Church, 24 Westbrook Road, Thornton Heath, Surrey, CR7 8PSNumber of properties1215Total number of Electors2057Number of postal voters274

TNH2 - Mersham Road Fellowship, Elim Pentecostal Church, Mersham Road, ThorntonHeath, CR7 8NSNumber of properties1253Total number of Electors2114Number of postal voters397

| TNH3 - St Alban`s Church H | all, 1 Whitehorse Lane, South Norwood, London, SE25 6RD |
|----------------------------|---|
| Number of properties | 1143 |
| Total number of Electors | 2000 |
| Number of postal voters | 253 |

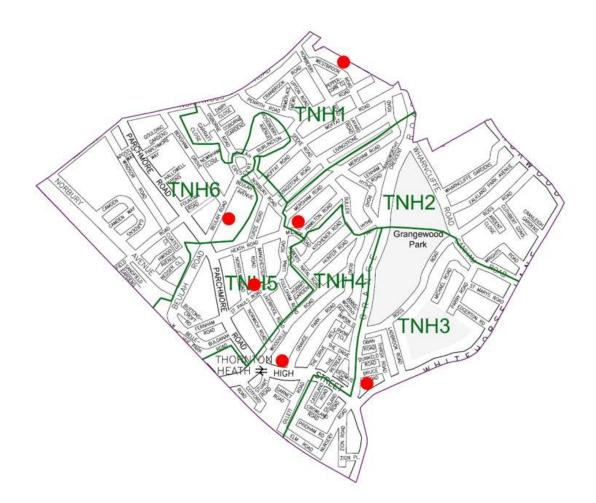
TNH4 - Thornton Heath Leisure Centre, 80-110 High Street, Thornton Heath, Surrey, CR7 8LF

| Number of properties | 1262 |
|--------------------------|------|
| Total number of Electors | 1928 |
| Number of postal voters | 240 |

TNH5 - St Paul's Church and Spring Community Centre, St Paul's Road, Thornton Heath,CR7 8NBNumber of properties1139

| | 1139 |
|--------------------------|------|
| Total number of Electors | 1693 |
| Number of postal voters | 257 |

TNH6 - Beulah Junior School, Beulah Road, Thornton Heath, Surrey, CR7 8JFNumber of properties1322Total number of Electors2044Number of postal voters279



The current division of the Ward is satisfactory, with the exception of a small number of properties which are in the incorrect polling district.

1 - 145 Grange Road SE25 6TQ all on the electoral register in polling district THN3 but they should be in Polling District THN4. 209 electors are affected this.

Other than this, the electorates for each polling district are within the Electoral Commissions recommended number of electors per polling station and there is no over-whelming case for changing the boundaries so soon after the introduction of new ward and polling district boundaries in 2018.

Each polling place in the ward provides good facilities for voting, providing suitable access for voters including those with a disability.

Recommendation:

Amend the electoral register to move the addresses listed above from THN3 to THN4 polling district. No other changes are recommended.

Revised Electorates:

TNH3 - St Alban's Church Hall, 1 Whitehorse Lane, South Norwood, London, SE25 6RD 1791

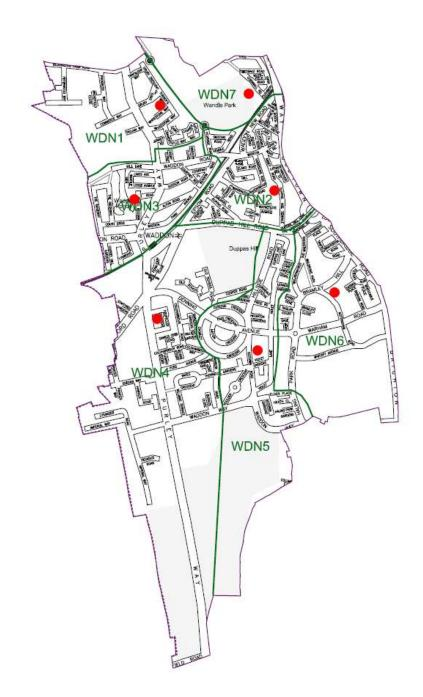
TNH4 - Thornton Heath Leisure Centre, 80-110 High Street, Thornton Heath, Surrey, CR7 8LF 2137

Waddon Ward

Current Polling Station and Polling District Information

WDN1 - Start Up Croydon, Weatherill House, 23 Whitestone Way, Croydon, CR0 4WF Number of properties 925 Total number of Electors 1279 Number of postal voters 255 WDN2 - Old Town Youth Club, Charles Major Centre, Duppas Hill Terrace, Croydon, CR0 4BA Number of properties 1469 Total number of Electors 2187 Number of postal voters 359 WDN3 - Temporary Polling Station, Nr Prescott House, 54 Waddon Court Road, Croydon CR0 4AG Number of properties 1035 Total number of Electors 2008 Number of postal voters 389 WDN4 - Waddon Leisure Centre, Purley Way, Croydon, CR0 4RG Number of properties 1278 Total number of Electors 2295 Number of postal voters 386 WDN5 - The Aerodrome Primary Academy, Goodwin Road, Croydon, CR0 4EJ Number of properties 981 Total number of Electors 1767 Number of postal voters 296 WDN6 - Bramley Hill Centre, 27 Bramley Hill, South Croydon, CR2 6LX Number of properties 1703 Total number of Electors 2507 Number of postal voters 556 WDN7 - Café, Wandle Park, Croydon, CR0 3RD Number of properties 180 Total number of Electors 268

Number of postal voters 33



The current division of the Ward is satisfactory. The electorates for each polling districts are within the Electoral Commissions recommended number of electors per polling station and there is no over-whelming case for changing the boundaries so soon after the introduction of new ward and polling district boundaries in 2018.

Each polling place in the ward provides good facilities for voting, providing suitable access for voters including those with a disability.

Recommendation:

West Thornton Ward

Current Polling Station and Polling District Information

| WTN1 - Kingfisher Nursery, | Galpins Road, Thornton Heath, CR7 6EL |
|----------------------------------|--|
| Number of properties | 881 |
| Total number of Electors | 1840 |
| Number of postal voters | 282 |
| WTN2 - Dominion House, 28 | 30 Brigstock Road, Thornton Heath CR7 7JE |
| Number of properties | 1208 |
| Total number of Electors | 1928 |
| Number of postal voters | 331 |
| WTN3 - Gonville Primary Sch | hool, Gonville Road, Thornton Heath, Surrey, CR7 6DL |
| Number of properties | 940 |
| Total number of Electors | 2017 |
| Number of postal voters | 369 |
| WTN4 - Life Tabernacle Chu | irch, Main Hall, 1 Campbell Road, Croydon, CR0 2SQ |
| Number of properties | 1454 |
| Total number of Electors | 2076 |
| Number of postal voters | 358 |
| WTN5 - Baptist Church Hall, | Boston Road, Thornton Heath, Surrey, CR0 3EJ |
| Number of properties | 1061 |
| Total number of Electors | 1941 |
| Number of postal voters | 269 |
| WTN6 - West Thornton Prim | ary School, Rosecourt Road, Croydon, Surrey, CR0 3BS |
| Number of properties | 1133 |
| Total number of Electors | 2082 |
| Number of postal voters | 335 |



The current division of the Ward is satisfactory. The electorates for each polling districts are within the Electoral Commissions recommended number of electors per polling station and there is no over-whelming case for changing the boundaries so soon after the introduction of new ward and polling district boundaries in 2018.

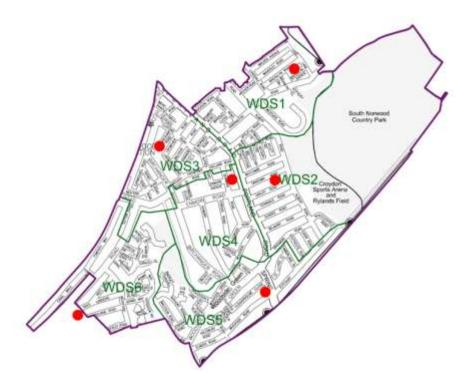
Each polling place in the ward provides good facilities for voting, providing suitable access for voters including those with a disability.

Recommendation:

Woodside Ward

Current Polling Station and Polling District Information

| WDS1 - The Den (Scout Hut | t), 30 Love Lane, South Norwood, London, SE25 4NG |
|--|--|
| Number of properties | 1220 |
| Total number of Electors | 2081 |
| Number of postal voters | 304 |
| WDS2 - Oasis Academy Rye | elands Nursey, Oakley Road, SE25 4XG |
| Number of properties | 1114 |
| Total number of Electors | 1912 |
| Number of postal voters | 316 |
| WDS3 - South Norwood Aca SE25 5QP Number of properties Total number of Electors Number of postal voters | ademy, Gresham Road Entrance , South Norwood, London, 1484 2233 331 |
| WDS4 - South Norwood Leis | sure Centre, Studio 2, Portland Road, London, SE25 4PT |
| Number of properties | 1154 |
| Total number of Electors | 1672 |
| Number of postal voters | 210 |
| WDS5 - Woodside Baptist C SE25 4SP Number of properties Total number of Electors Number of postal voters | hurch - Hall Adjoining, Spring Lane, South Norwood, London, 1185 1912 275 |
| WDS6 - Robert Fitzroy Acad | lemy, Northway Road, Croydon, CR0 6JJ |
| Number of properties | 1170 |
| Total number of Electors | 2096 |
| Number of postal voters | 297 |



The current division of the Ward is satisfactory, with the exception of a small number of properties which are in the incorrect polling districts.

93 -167 Portland Road, SE25 are on the electoral register in polling district WDS3. They are located in Polling District WDS1. 85 electors are affected by this.

169-179 Portland Road, SE25 are on the electoral register in polling district WDS3. They should be in polling district WDS2. 16 electors are affected by this.

Other than this, the electorates for each polling district are within the Electoral Commissions recommended number of electors per polling station and there is no over-whelming case for changing the boundaries so soon after the introduction of new ward and polling district boundaries in 2018.

Each polling place in the ward provides good facilities for voting, providing suitable access for voters including those with a disability.

Recommendation:

Amend the electoral register to move the addresses listed above from WDS3 to WDS1 and WDS2 polling districts. No other changes are recommended.

Revised Electorates:

WDS1 - The Den (Scout Hut), 30 Love Lane, South Norwood, London, SE25 4NG 2166

WDS2 - Oasis Academy Ryelands Nursey, Oakley Road, SE25 4XG 1928

WDS3 - South Norwood Academy, Gresham Road Entrance , South Norwood, London, SE25 5QP 2132