LOCAL HERITAGE AREAS 2016

05 August 2016

Boundary to The Dutch Village amended as a Main Modification June 2017

All recommendations in this document were adopted as part of the

Croydon Local Plan on 27 February 2018

This information should be used as evidence base for the Croydon Local Plan



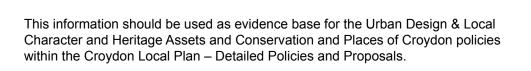
CONTENTS

SE I	CTION 1: INTRODUCTION Aims of the document	5
II	Background information	5
Ш	· ·	5
	Review process	6
V	Scope of assessment	6
	Areas examined against the local heritage area designation criteria	6
	List of Recommendations	9
SE	CTION 2:	
AR	EAS PROPOSED FOR THE LOCAL HERITAGE AREA DESIGNATION	NC
1.	Addiscombe College Estate	12
2.	Auckland Road	14
3.	Beatrice Avenue	17
4.	Bingham Road	20
5.	Birdhurst Road	22
6.	Bishops Walk area	25
7.	Brighton Road	28
8.	Campden Road and Spencer Road	31
9.	Chipstead Valley Road	33
10.	Henderson Road	35
11.	ingatestone Road & Brocklesby Road	38
12.	Laud Street Area	41
13.	London Road (Broad Green)	43
14.	London Road (Norbury)	45
15.	Pollards Hill South	49
16.	Portland Road Terrace	52
17.	Portland Road Market Parade	55
18.	St Peter's Road	57
19.	South End with Ye Market	60
20.	Station Approach in Coulsdon	64
21.	Stoats Nest Village	66
22.	Stuart Crescent	68
23.	The Dutch Village	71
24.	Thornton Heath District Centre	74
25.	Upper Shirley Road	78

SECTION 3:

AREAS WHICH DID NOT MEET DESIGNATION CRITERIA	
1. Addiscombe	82
2. Ashburton Park	86
3. Box Ridge Avenue Purley Rise and Hill Road	87
4. Cheston Avenue	89
5. Court Avenue	91
6. 157-187 Covington Way	93
7. Denning Avenue	95
8. Dornton Road	97
9. Ecclesbourne Road	99
10. East Hill and part of Hook Hill	101
11. Elstan Way cottages	103
12. Epsom Road area	104
13. Foxley Lane	106
14. Hartley Farm Area	108
15. Huntly Road & Sangley Road	110
16. 140-158 Melfort Road	112
17. 169-205 Melfort Road	114
18. Oakwood Avenue and Purley Hill	116
19. Peaks Hill	118
20. Penwortham Road	120
21. Preston Road	122
22. Purley Way, Airport House and Gate House	124
23. St Paul's Road	126
24. 15-55 Stanhope Road	128
25. West Hill	130
26. Whitgift Estate	132
27. Wickham Road cottages	135
28. Woodcote Estate	136
29. Woodcote Valley Road	138
30. Woodland Way	140
SECTION 4: GLOSSARY	143

SECTION 1: INTRODUCTION



I AIMS OF THE DOCUMENT

The purpose of this document is to:

- Provide a robust and transparent criteria for the designation of Local Heritage Areas that meets National Planning Policy Framework requirements and represents a comprehensive and sound basis for designation.
- 2. Provide an explanation for the transition from Local Areas of Special Character to Local Heritage Areas.
- 3. Assess existing Local Areas of Special Character and those proposed in the course of consultation of the Croydon Local Plan: Detailed Planning Policies against the new set of designation criteria.
- 4. Recommend designations to enable the management of development in the assessed areas.
- 5. Make information about local heritage areas, including descriptions and reasons for designation, publicly accessible.

II BACKGROUND INFORMATION

Croydon Replacement Unitary Development Plan (UDP) 2006 recognised historic areas of the borough which, although unlikely to meet the criteria for designation as a conservation area, possessed sufficient architectural, townscape and/or environmental quality to be of significant local value. They were defined by Croydon Council in 1995 as Local Areas of Special Character (LASC) and the first group of 24 were designated in 1997. A further 19 LASCs were identified after a boroughwide review of conservation areas and LASCs in 2007-2008 and were adopted with the Croydon Local Plan: Strategic Policies in 2013.

These designations were assessed on the following criteria:

- an area or group of buildings possessing an overall character with identifiable or distinctive features (e.g details, decoration and materials) that are worthy of preservation
- an area or group of buildings which can be considered as a good and well preserved example of a particular style of architecture
- an area or group of buildings of particular character, built as a single development over a short period of time
- an area or group of buildings representative of a good example of a particular style or age of housing
- an urban area that is distinguished by the quality or extent of its landscape
- an area that is distinguished from the surrounding area by the planned layout of its road pattern combined with a consistent style of architecture

Whilst conservation areas represent a special architectural or historic interest, considered to be of national significance, LASCs recognised distinctive and

particularly high quality examples of more familiar types of local historic development. The UDP policy emphasised the importance of retaining and restoring buildings that contribute to the special character of the area and encourages alterations that respect the quality, setting and character of neighbouring buildings in the LASC.

III CRITERIA FOR LOCAL HERITAGE AREA DESIGNATION

A comprehensive set of designation criteria has been developed to reflect the change of status from LASC to Local Heritage Areas. This change ensured that the new designation aligns with the policy framework introduced by the National Planning Policy Framework (2012) and the Croydon Local Plan: Strategic Policies with associated evidence base related to the Borough Character Appraisal (2013). The criteria is based upon the original LASC designation criteria outlined in the Croydon Unitary Development Plan (1992 and 2006) and the results of the public consultation on the Croydon Local Plan: Strategic Policies (Partial Review) and Croydon Local Plan: Detailed Policies and Proposals (2014).

In order to qualify for designation as a Local Heritage Area, an area must be of heritage significance; and meet one or more of the following three criteria:

ARCHITECTURE:

The architecture in the area must be of a high quality, distinctive and well preserved. This is because:

- The collective value of a group of historic buildings has a consistent architectural form, style, features, detailing or materials; and
- the group will often, but not always, have been built as a single development over a short period of time.

TOWNSCAPE:

The townscape of the area must be of a high quality, distinctive and well preserved. This is because:

- · of the attractive and historic composition of the urban form; and
- the area will often, but not always, have been planned.

LANDSCAPE:

The landscape of the area must be of a high quality, distinctive and well preserved. This is because:

- of the distinguishing quality, extent or features of its historic landscape; and
- · it will often, but not always, have been planned

IV REVIEW PROCESS

The report is a result of the detailed review conducted by the Council consisting of:

- Public consultation completed in autumn 2013 on the designation criteria and call for new areas to be considered for designation
- Re-engagement with the public completed in winter 2014 with those who proposed sites for LHA designation
- · Desk top studies completed in winter 2014
- · Historic research completed in spring summer 2014
- Site visits completed in spring summer 2014
- Internal workshops within Department of Development and Environment completed in summer 2014
- Consultations with Councillors through Members' Liaison Group completed in November 2014.
- Public consultation completed in autumn 2015

V SCOPE OF ASSESSMENT

The review of proposed areas set out in section 2 of this document includes a map showing the extent of each area's boundary and immediate surrounding local context. Each area has the following layout structure:

RECOMMENDATIONS

This section includes:

- · Information about the current designation status of the area
- Summary of criteria conformity
- Recommendation for planning designation providing appropriate recognition and management guidance for the character of the area.

DESCRIPTION

This section includes:

- · A description of which of the Places of Croydon each area is located
- The predominant local character as described in the Borough Character Appraisal which forms a part of the evidence base to the Croydon Local Plan Strategic Policies, adopted by full Council in April 2013 and in Appendix 10 of the emerging Croydon Local Plan: Detailed Planning Policies
- A summary of the key physical characteristics and elements that contribute to its special character.

ASSESSMENT

This section provides a detailed assessment covers areas of designation criteria and includes:

- · Heritage significance including age, authenticity and cultural links
- Architectural significance including architectural style, materials and features, notable buildings
- Townscape quality including townscape and streetscape character, spatial relations between buildings and landscape, distinctive high quality townscape features
- Landscape quality including topography, soft landscaping, external visual relations, distinctive high quality landscape features.

ISSUES & THREATS

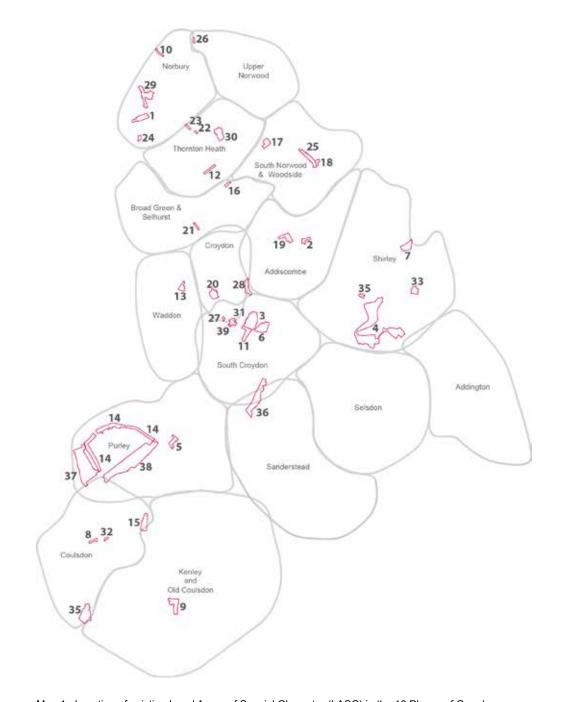
Existing issues and threats to the special character of local heritage areas were identified to be able to assess the need for an Article 4 direction to protect its distinctive qualities.

VI AREAS EXAMINED AGAINST THE LOCAL HERITAGE AREA DESIGNATION CRITERIA:

There are 39 LASCs currently designated in Croydon (see Map 1):

- Beatrice Avenue
- 2. 10-49 Bingham Road
- 3. Birdhurst Road
- 4. Bishop's Walk
- 5. Brighton Road
- 6. Campden Road and Spencer Road
- 7. Cheston Avenue
- 8. Chipstead Valley Road 59-127
- Court Avenue
- 10. Covington Way 157-187
- 11. Dornton Road
- 12. Ecclesbourne Road
- 3. Epsom Road
- 14. Foxley Lane, & Smitham Bottom Lane
- 15. Hartley Farm Area
- 16. Henderson Road

- 17. Huntly Road and Sangley Road
- 18. Ingatestone Road
- 19. Inglis Road area
- 20. Laud Street area
- 21. London Road
- 22. Melfort Road 140-158 (even)
- 23. Melfort Road 169-205 (odd)
- 24. Pollards Hill South
- 25. Portland Road
- 26. Preston Road
- 27. South End
- 28. 15-55 Stanhope Road, Park Hill
- 29. St Helen's Road
- 30. St Paul's Road
- 31. St Peter's Road
- 32. Station Approach
- 33. Stuart Crescent
- 34. The Netherlands and Wilhelmina Avenue
- 35. Upper Shirley Road
- 36. West Hill
- 37. Woodcote Estate
- 38. Woodcote Valley Road
- 39. Ye Market 1-12



Map 1. Location of existing Local Areas of Special Character (LASC) in the 16 Places of Croydon.

17 new proposals for LHAs were made during the course of the Croydon Local Plan: Detailed Policies and Proposals' consultations (see Map 2)

- Addiscombe including area between Northampton Road and Shirley Road, Addiscombe Road and Lower Addiscombe Road, Ashburton Avenue, Carlyle Road and Cheyene Walk, Greecourt Gardens and vicinity
- 2. Ashburton Park and the Old Library
- 3. Auckland Road and Howley Road
- 4. Box Ridge
- 5. Denning Road area
- 6. East Hill and part of The Hook
- 7. Elstan Way Cottages
- 8. Oakwood Avenue
- 9. Peaks Hill
- 10. Penwortham Road
- 11. Purley Airport House and Gate House Hill
- 12. Stoats Nest Village
- 13. Thornton Heath High Street
- 14. Whitgift Estate including Grimwade Ave, Sandilands, Fitzjames Ave, Mapledale Ave, Harland Ave, Radcliffe Road (south of Harland Ave) Ranmore Ave, Deepden Ave (Except for No.2) Woodbury close, South side of Addiscombe Road between the Shirley Park Golf Club and Woodbury Close
- 15. Wickham Road cottages
- 16. Woodland Way

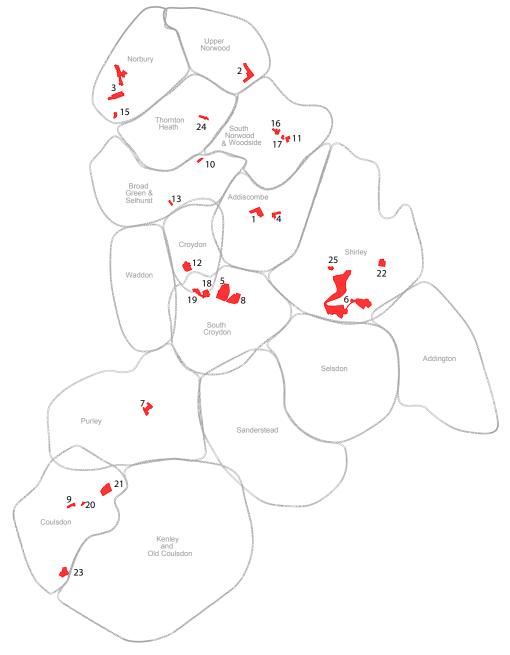


Map 2. Locations of additional areas considered for Local Heritage Area (LHA) designation

VII LIST OF RECOMMENDATIONS

The following areas are recommended for designation as Local Heritage Areas

- 1. Addiscombe College Estate
- 2. Auckland Road
- 3. Beatrice Avenue
- 4. Bingham Road
- 5. Birdhurst Road
- 6. Bishops Walk
- 7. Brighton Road area
- 8. Campden Road and Spencer Road
- 9. Chipstead Valley Road (St Dunstan's Cottages)
- 10. Henderson Road
- 11. Ingatestone Road area
- 12. Laud Street area
- 13. London Road (Broad Green)
- 14. London Road (Norbury)
- 15. Pollards Hill South
- 16. Portland Road Terrace
- 17. Portland Road Market Parade
- 18. St Peter's Road area
- 19. South End and Ye Market
- 20. Station Approach
- 21. Stoat Nest Village
- 22. Stuart Crescent
- 23. The Dutch Village
- 24. Thornton Heath District Centre
- 25. Upper Shirley Road



Map 3. Location of areas recommended for Local Heritage Area (LHA) designation.