

Flood Risk Information

V1.0 October 2020

This document provides supporting information to the CRF Multi-Agency Flood Response Guidance.

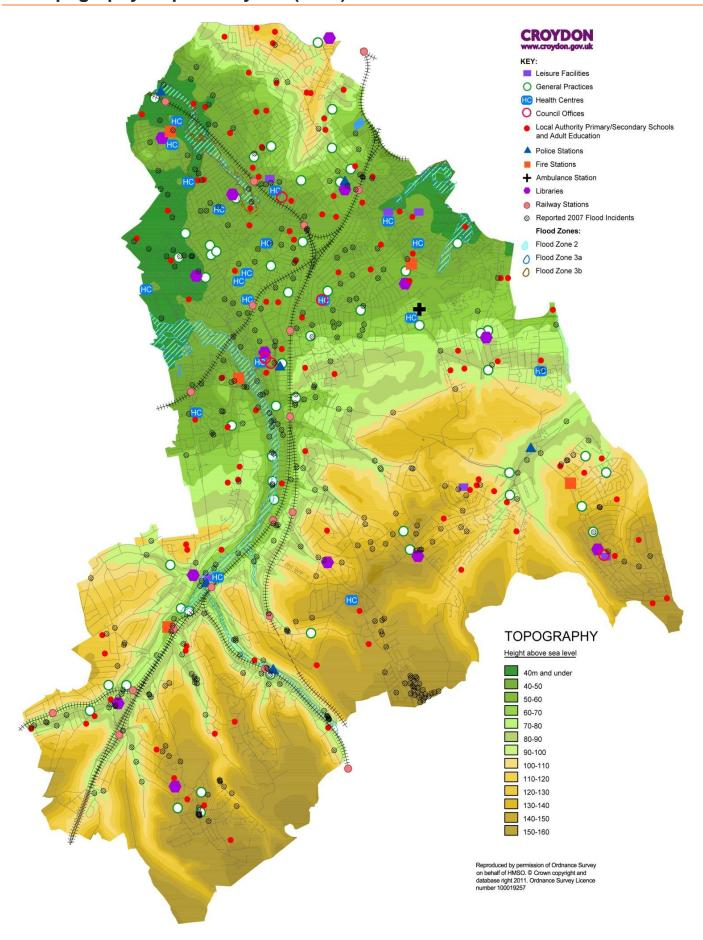
Authored by:

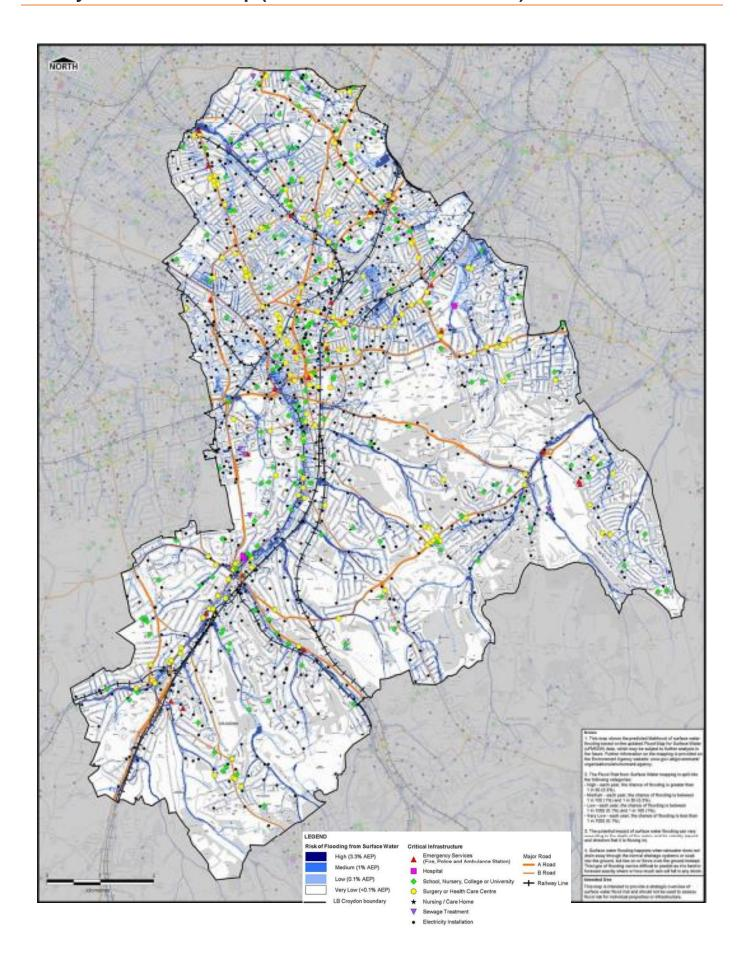
Croydon Resilience Team
Place Department
Bernard Weatherill House, 8 Mint Walk
Croydon, CR0 1EA
emergencyplanning@croydon.gov.uk

Contents

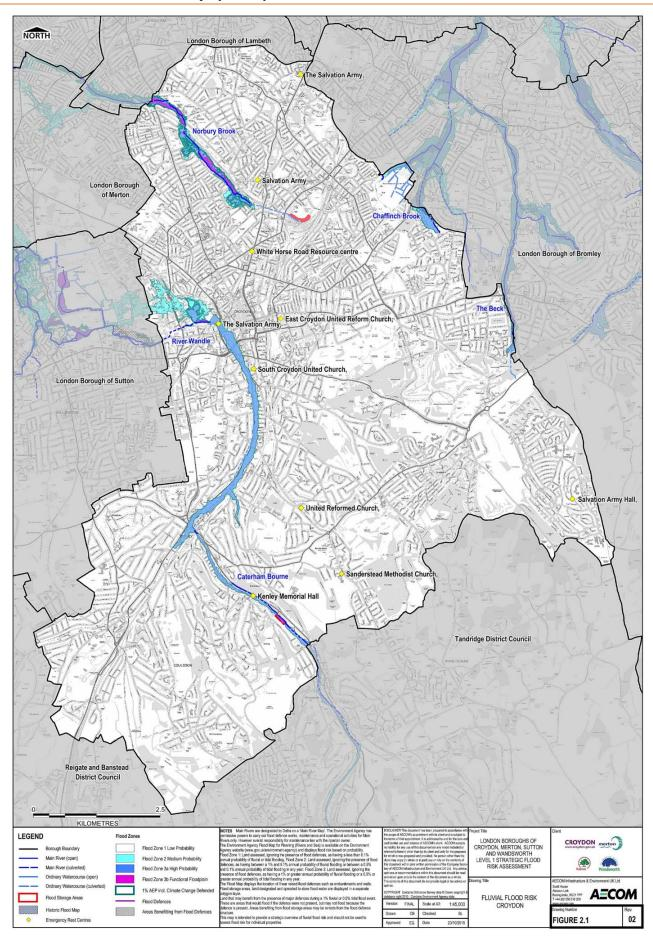
1 T	opography Map of Croydon (2011)	3
	ey Infrastructure Map (with surface water flood risk)	
3 F	luvial Flood Risk Map (2015)	5
4 F	luvial Flood Risk Zone Assessments	6
4.1	River Wandle Flood Warning Zone	7
4.2	Norbury Brook Flood Warning Zone	9
4.3	Chaffinch Brook and St James Stream at Elmers End Flood Warning Zone	11
5 S	urface Water Flood Risk Summary	13
5.1	CDA Flood Risk Summary – CDA_040 Purley Cross	18
5.2	CDA Flood Risk Summary – CDA_041 Brighton Road	19
5.3	CDA Flood Risk Summary – CDA_043 South and Central Croydon	20
6 G	Froundwater Flood Risk Summary	21
6.1	Caterham Bourne Catchment	21
6.2	Groundwater Alert for South East London	21

1 Topography Map of Croydon (2011)





3 Fluvial Flood Risk Map (2015)



4 Fluvial Flood Risk Zone Assessments

There are 3 flood zones as defined by the EA; Flood Zone 1, 2 and 3. The flood zones are based on the likelihood of an area flooding, with flood zone 1 areas least likely to flood and flood zone 3 areas more likely to flood. Flood zone 3b's are classified as functional floodplain, and are deemed to be the most at risk land of flooding. In Croydon, as **Table 1** demonstrates, there are 235 residential properties at the highest risk of flooding.

	Flood Zone 1		Flood Zone 2		Flo	Flood Zone 3a		Flood Zone 3b		3b		
	Residential	Non- residential	Unclassified	Residential	Non- residential	Unclassified	Residential	Non- residential	Unclassified	Residential	Non- residential	Unclassified
TOTAL	144,140	6,149	8,649	1,030	113	107	3,913	380	326	235	48	15

Table 1 - Properties at risk of fluvial flooding in London Borough of Croydon by Flood Zone (2015)

The Environment Agency acknowledges three fluvial Flood Warning Areas (FWA) in the London Borough of Croydon. These are as follows:

Flood Warning Area	FWA Code
The River Wandle at Beddington Park	064WF41BeddPark
The Norbury Brook at Thornton Heath and Streatham Vale	064FWF41Norbury
Chaffinch Brook and St James Stream at Elmers End	064FWF43UpprElm

London Borough of Merton

Legend

London Borough of Bromley

Legend

Borough Boundary

Flood Warning Area

Chaffirch Brook and St. James Stream at Elmers End and Upper Elmers End

Notary Brook at Thornton Health and Stretham Vale

Rover Warnley Brook at Thornton Health and Stretham Vale

Rover Warnley Brook at Thornton Health and Stretham Vale

Rover Warnley Brook at Thornton Health and Stretham Vale

Rover Warnley Brook at Thornton Health and Stretham Vale

Rover Warnley Brook at Thornton Health and Stretham Vale

Rover Warnley Brook at Thornton Health and Stretham Vale

Rover Warnley Brook at Thornton Health and Stretham Vale

Rover Warnley Brook at Thornton Health and Stretham Vale

Rover Warnley Brook at Thornton Health and Stretham Vale

Rover Warnley Brook at Thornton Health and Stretham Vale

Rover Warnley Brook at Thornton Health and Stretham Vale

Rover Warnley Brook at Thornton Health and Stretham Vale

Rover Warnley Brook at Thornton Health and Stretham Vale

Rover Warnley Brook at Thornton Health and Stretham Vale

Rover Warnley Brook at Thornton Health and Stretham Vale

Rover Warnley Brook at Thornton Health and Stretham Vale

Rover Warnley Brook at Thornton Health and Stretham Vale

Rover Warnley Brook at Thornton Health and Stretham Vale

Rover Warnley Brook at Thornton Health and Stretham Vale

Rover Warnley Brook at Thornton Health and Stretham Vale

Rover Warnley Brook at Thornton Health and Stretham Vale

Rover Warnley Brook at Thornton Health and Stretham Vale

Rover Warnley Brook at Thornton Health and Stretham Vale

Rover Warnley Brook at Thornton Health and Stretham Vale

Rover Warnley Brook at Thornton Health and Stretham Vale

Rover Warnley Brook at Thornton Health and Stretham Vale

Rover Warnley Brook at Thornton Health and Stretham Vale

Rover Warnley Brook at Thornton Health and Stretham Vale

Rover Warnley Brook at Thornton Health and Stretham Vale

Rover Warnley Brook at Thornton Health and Stretham Vale

Rover Warnley Brook at Thornton Health and Stretham Vale

Rover Warnley Bro

Figure 1 - Croydon Flood Warning Areas (2015, SFRA)

4.1 River Wandle Flood Warning Zone



Figure 2 – Flood map for Wandle flood warning zone

Please note: the FWA area information on the following page, sourced by the Environment Agency, may have slight inaccuracies (e.g. property numbers) or omissions (e.g. new infrastructure) as the current assessment is a now few years old and awaiting a revision as part of the Agency review cycle.

Flood Warning A	rea		Flood Warning Area Reference Code				
The River Wandle	at Beddington Parl	k	064FWF41BeddPark				
Locations Affect	ed		Messages Issued (EA)				
warning area is be west across Wand the boundary with north boundary is	ne Borough contained bunded by Roman Walle Park across the International the London Borough Factory Lane and Estandary is the edguill Lane.	Vay spreading Purley Way to gh of Sutton. The Beddington Farm	 Flood Warning Flood Warning Update Severe Flood Warning Floodline Quickdial Code 173802 Lead Time 				
			2 hours				
Frequency of Flooding	Probability of Flooding	Properties at Risk	<u> </u>	on Floodline Warnings rect			
1:1000	0.1% (low)	1450	Fully	Extended Direct			
1:100	1% (medium)	257	i uny	Warnings*			
1:20	5% (high)	18	182	942			
1:5	20% (very high)	6	102	942			
Key Infrastructu	re						
Southern Lane Tram line	Network Gas Holde	r site, Factory	A23A236Kingsley Primary S	School, Thomson Crescent			

History of Flooding

Month / Year	Number of Properties / areas affected
July 2007	6 properties flooded (2 properties flooded, Wood Street and New Road in Mitcham. 4 properties flooded Richmond Green and Beddington)
1991	41 properties flooded
August 1981	89 properties flooded
1979	3 properties flooded
1978	21 properties flooded
1977	59 properties flooded
1975	20 properties flooded, including 15 in Beddington
1970	59 properties flooded
September 1968	54 properties flooded
1966	10 properties flooded

Flood Defences / Alleviation Measures

As the result of frequent flooding, the River Wandle has had major flood alleviation works carried out along its length from the River Thames to Richmond Green. Wandle Park and Beddington Park act as flood plains to take additional river flows.

Other Information

On receipt of a flood warning, Wandle Park and Beddington Park are expected to flood. It is
anticipated that water may accumulate on roads, it is not expected that properties will flood to any
great depth. It is possible that the car parks on the retail parks of Purley Way will flood.

*Properties can benefit from full registration or Extended Direct Warnings (EDW) - a limited opt-out service to homes and businesses at 'high-risk' from flooding, who are currently not registered to receive warnings.

4.2 Norbury Brook Flood Warning Zone

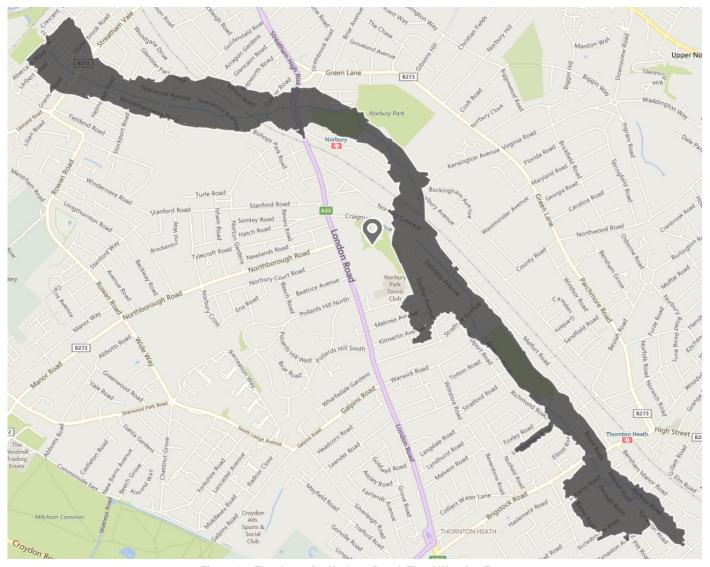


Figure 3 – Flood map for Norbury Brook Flood Warning Zone

Please note: the FWA area information on the following page, sourced by the Environment Agency, may have slight inaccuracies (e.g. property numbers) or omissions (e.g. new infrastructure) as the current assessment is a now few years old and awaiting a revision as part of the Agency review cycle.

Flood Warning	Area		Flood Warning Area Reference Code			
The Norbury Bro Streatham Vale	ok at Thornton Heat	h and	064FWF41Norbury			
Locations Affec	ted		Messages Issued (EA)			
tributary of the Ri industrial and res	ok (River Graveney) iver Wandle. It flows iidential areas. Area – Boswell Road, Ze	s through s at risk include:	Flood WarningFlood Warning UpdateSevere Flood Warning			
Geneva Road, Lu	ucern Road, Brook I	Road, Elliott	Floodline Quickdial Code	9		
Avenue, Dunbar Avenue, Dalmen	renue, Strathyre Ave Avenue, Melrose Av y Avenue, Craignish t and Norbury Aven	venue, Ederline Avenue,	173801			
1	Gardens and Gran		Lead Time			
Norbury – Ruala	Gardens and Gran	ville Garderis.	2 hours			
Frequency of Flooding	Probability of Flooding	Properties at Risk	Properties registered on Floodline Warnings Direct			
1:1000	0.1% (low)	1971	Fully	Extended Direct		
1:100	1% (medium)	1130	Warnings*			
1:20	5% (high)	259	169 1581			
1:5	20% (very high)	4	100	1001		
Var Infrastructi						

Key Infrastructure

- Kensington Avenue Infant School, Kensington Avenue
- Kensington Avenue Junior School, Kensington Avenue

History of Flooding

Month / Year	Number of Properties / areas affected
July 2007	1 property flooded, Dalmeny Avenue
July 1997	9 properties flooded
1983	39 properties flooded
September 1973	175 properties flooded
September 1968	14 properties flooded

Flood Defences / Alleviation Measures

Due to the increased need for housing in South London, various improvement schemes were put in place by Surrey County Council to reduce risk from the 1920s onwards. This involved construction of concrete walls, flood defences and culverts. The scheme was designed to provide a level of protection to approximately a 1 in 50 year flood event (2% probability in any given year). This scheme is currently being reviewed as part of the Wandle and Graveney Strategy.

Other Information

- On receipt of a flood warning, it is expected that Norbury Park will flood and take most of the excess water, properties adjoining the park may flood but it is not anticipated to any great depth.
- A key issue in this catchment is the ongoing problem of fly-tipping and high levels of rubbish in the Norbury Brook. This causes an increased risk of blockages, particularly at trash screens.

^{*}Properties can benefit from full registration or Extended Direct Warnings (EDW) - a limited opt-out service to homes and businesses at 'high-risk' from flooding, who are currently not registered to receive warnings.

4.3 Chaffinch Brook and St James Stream at Elmers End Flood Warning Zone

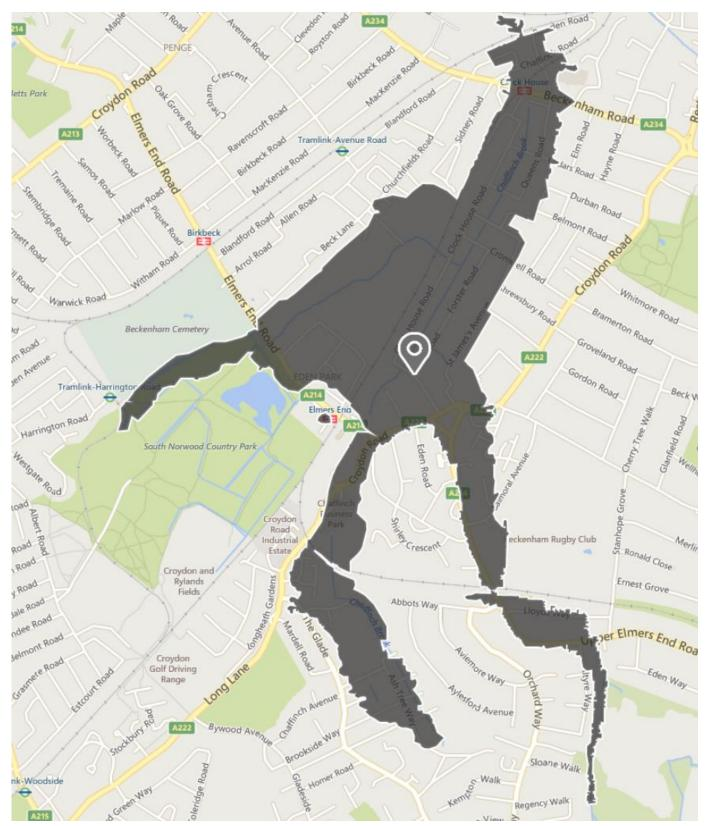


Figure 4 - flood map of Chaffinch Brook Flood Warning Zone

Please note: the FWA area information on the following page, sourced by the Environment Agency, may have slight inaccuracies (e.g. property numbers) or omissions (e.g. new infrastructure) as the current assessment is a now few years old and awaiting a revision as part of the Agency review cycle.

Flood Warning Area	Flood Warning Area Reference Code
The Chaffinch Brook and St James Stream at Elmers End and Upper Elmers End	064FWF43UpprElm
Locations Affected	Messages Issued (EA)
The Chaffinch Brook flows from Croydon through Beckenham to the River Ravensbourne confluence and is joined by St. James Stream.	Flood WarningFlood Warning Update
In the lower reaches, the Chaffinch Brook is known as the Pool River. Areas at risk include:	Severe Flood Warning Floodline Quickdial Code
Chaffinch Brook (Upper Elmers End to Elmers End) - Horton Way,	173911
Mallard Way, Puffin Close, Croydon Road, Elmers End Road, Wimbourne Way, Clock House Road and Forster Road. St James'	Lead Time
Stream - Altyre Way, Upper Elmers End Road, Holly Close, Priory Close and St. James' Avenue.	2 hours

Frequency of Flooding	Probability of Flooding	Properties at Risk	Properties registered on Floodline Warnings Direct		
1:1000	0.1% (low)	1516	Fully	Extended Direct	
1:100	1% (medium)	429	luny	Warnings*	
1:20	5% (high)	158	132 149		
1:5	20% (very high)	42	132	1751	

Key Infrastructure

Monks Orchard Primary School

History of Flooding

Month / Year	Number of Properties / areas affected
July 2007	Around 40mm of rain fell on 20 July, causing the Spring Brook to come out of banks. There was also a blockage on a trash screen. 3 business flooded on Bromley Road (junction with Downham Lane) and 9 houses flooded on Downham.
1997	3 properties flooded and 1 road flooded
August 1981	47 properties flooded
1974	41 properties flooded
1973	47 properties flooded
1969	6 properties flooded
1968 September	Extensive flooding was experienced; numerous properties and roads were affected in the Orpington, Bromley and Chislehurst areas.

Flood Defences / Alleviation Measures

Croydon secured Government funding in 2018 and is working jointly with Bromley Council and the EA to undertake a feasibility flood alleviation study which will look into the flooding mechanism within the Chaffinch Brook catchment, and identify viable/affordable long term measures that could be implemented to better manage the flood risks. The study in currently in the Optioneering Stage and is anticipated to be completed by December 2020. Although this date may now change due to the impact of the COVID-19

Other Information

- On receipt of a flood warning, it is expected that some flooding of roads and a little in property will
 occur.
- The Ravensbourne Catchment is highly urbanised, and has many debris screens throughout the catchment. These screens are very susceptible to blockages and can cause flooding at many locations. Proactive action is taken to try to ensure that screens are kept clear, especially when the weather forecast is poor.

^{*}Properties can benefit from full registration or Extended Direct Warnings (EDW) - a limited opt-out service to homes and businesses at 'high-risk' from flooding, who are currently not registered to receive warnings.

5 Surface Water Flood Risk Summary

According to national research undertaken by Defra¹, Croydon is ranked the 4th settlement in England most susceptible to surface water (pluvial) flooding, with as many as 21,100 properties estimated to be at risk. London Borough of Croydon's growth strategy provides an increase of approximately 21,510 new homes and many new jobs; these plans for urbanisation and redevelopment within London Borough of Croydon present a significant challenge to the existing drainage systems. **Table 4** dissects the number of residential and non-residential properties at a low, medium and high risk of surface water flooding in Croydon, based on the Environment Agency's 'Flood Risk for Surface Water' mapping.

Direct rainfall modelling has been undertaken across the entire Borough for five specified return periods. The results of this modelling have been used to identify Local Flood Risk Zones (LFRZs) where flooding affects houses, businesses or infrastructure. Those areas identified to be at more significant risk have been delineated into Critical Drainage Areas (CDAs) representing one or several LFRZs as well as the contributing catchment area and features that influence the predicted flood extent.

Within the London Borough of Croydon, sixteen CDAs have been identified and can be seen in **Figure 6**. The chief mechanisms for flooding can be broadly divided into two categories;

- Scattered Flooding Incidents geographically dispersed and relatively isolated flooding of individual properties or small groups of properties (e.g. Chipstead Valley Road, Woodside, South Norwood);
- More Severe Pluvial Flooding more significant pluvial flooding with interlinked sources of flooding, multiple asset owners and typically affecting a significantly greater number of properties (e.g., Brighton Road, Purley Cross and South and Central Croydon).

CDA_043 South and Central Croydon, CDA_041 Brighton Road and CDA_040 Purley Cross have the greatest number of receptors at risk of flooding, in proportion to the size of the CDA. The CDA for South and Central Croydon is also identified to have the greatest amount of critical infrastructure at risk and the highest number of commercial properties.

No single organisation has overall responsibility for surface water flooding with different aspects of the drainage system falling to either The Highway Authority (in this case London Borough of Croydon Council), Thames Water, riparian owners and Transport for London (red routes including the A23, A24 and A232).

July 2020 update: the SWMP and the CDAs are currently being reviewed by the council's Professional Services Provider, Arcadis. Additional hydraulic modelling works are being undertaken which may see existing CDAs extended or new ones created.

¹ National Rank Order of Settlements Susceptible to Surface Water Flooding, Defra 2009 Croydon Flood Risk Information v1.0

		uFMfSW Lo	w	uf	MfSW Medi	um	ul	FMfSW High	
Drainage Catchment	Residential	Non- residential	Unclassified	Residential	Non- residential	Unclassified	Residential	Non- residential	Unclassified
DC20	691	22	28	221	7	12	158	4	8
DC21	629	3	28	245	4	5	79	9	1
DC22	9,977	461	410	2,731	124	118	1,132	131	93
DC23	322	2	18	41	0	5	16	0	0
DC37	771	57	101	291	40	25	101	106	31
DC38	2,654	156	155	519	75	35	123	26	13
DC39	5,106	394	396	2,669	454	231	1,998	278	159
DC40	3,811	131	205	1,220	61	62	568	28	56
DC41	176	35	12	79	1	3	36	1	3
DC42	2,701	50	104	726	29	42	594	25	47
DC43	484	28	21	134	21	6	27	6	0
DC44	574	5	14	141	5	10	118	3	6
DC45	601	5	15	117	5	7	131	66	1
DC46	899	11	29	247	0	13	223	7	19
DC47	223	9	47	117	1	8	93	7	10
DC53	49	2	6	15	2	2	49	0	1
DC54	496	15	25	93	21	13	21	11	8
DC55	810	17	40	194	2	7	132	1	5
DC56	1,116	31	68	294	19	34	257	28	52
TOTAL	32,090	1,434	1,722	10,094	871	638	5,856	737	513

Notes: The property counts are generated by calculating the number of properties that intersect with each of the categories within the uFMfSW. Where properties intersect two or three categories from the uFMfSW, the property has been counted in the category of greatest risk. Counts have been provided by Drainage Catchment.

Ordnance Survey MasterMap was used to provide a dataset of all the buildings in the study area. Polygons with feature codes 10021, 10062, 10185 and 10187 were classified as buildings. The number of addresses located at basement or ground floor level associated with each OSMM building polygon was determined using the Environment Agency National Receptor Database (NRD). The NRD was also used to determine the use of the property, based on definitions (MCM Codes) within Appendix 3.1 of the Multi-Coloured Manual [2]. These have been grouped into three categories; Residential, Non-Residential, Unclassified.

Table 2 - Properties at risk of surface water flooding in London Borough of Croydon by Drainage Catchment (2015)

Table 3 - Properties at risk of surface water flooding

No. Properties at Risk of Surface Water Flooding in Croydon At Risk								
(based on Environi mapping)	ment Agency 'Flood Risk	Low	Medium	High				
Residential Total			33,614 10,440 3,714 2,455 1,272 578					
	Commercial & Industria	Commercial & Industrial						
		Emergency Services (Fire, Police & Ambulance Station)	11	6	3			
		Hospitals	3	3	2			
	Critical Infrastructure	Schools and Education Facilities	72	35				
Non Residential		Surgery or Health Care	67	32	12			
		Residential Home	5	1	1			
		Sewage Treatment	3	Low Medium 33,614 10,440 2,455 1,272 11 6 3 3 134 72 67 32 5 1 3 2 68 27 147 63 2,893 1,478				
		Electricity Sub Station or Building	68	27	14			
	Other	Other						
		Non Residential Total	2,893	1,478	680			
		Total	36,507	11,918	4,394			

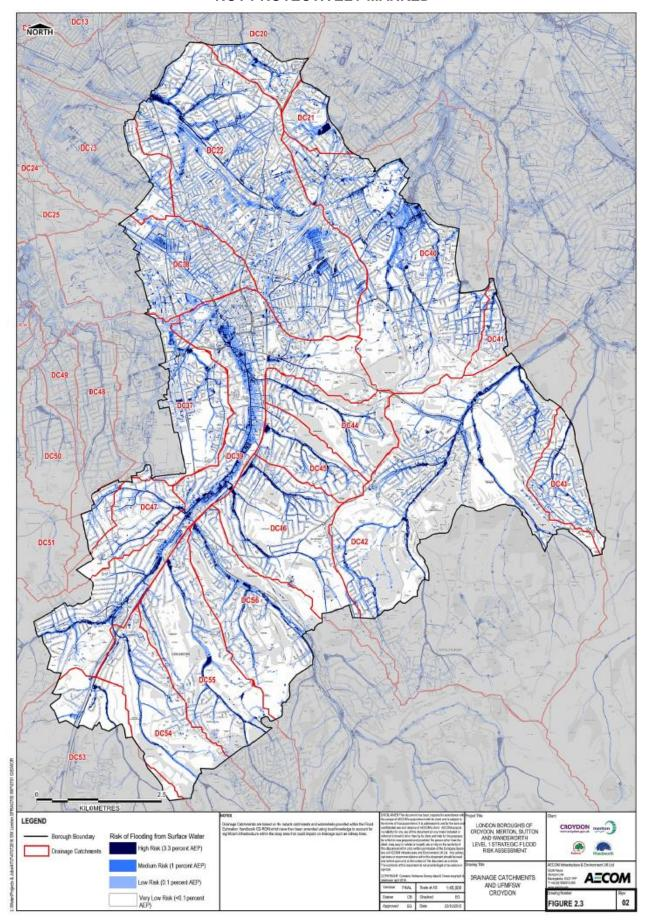


Figure 5 - Map of Surface Water Flooding with drainage catchments (2015)

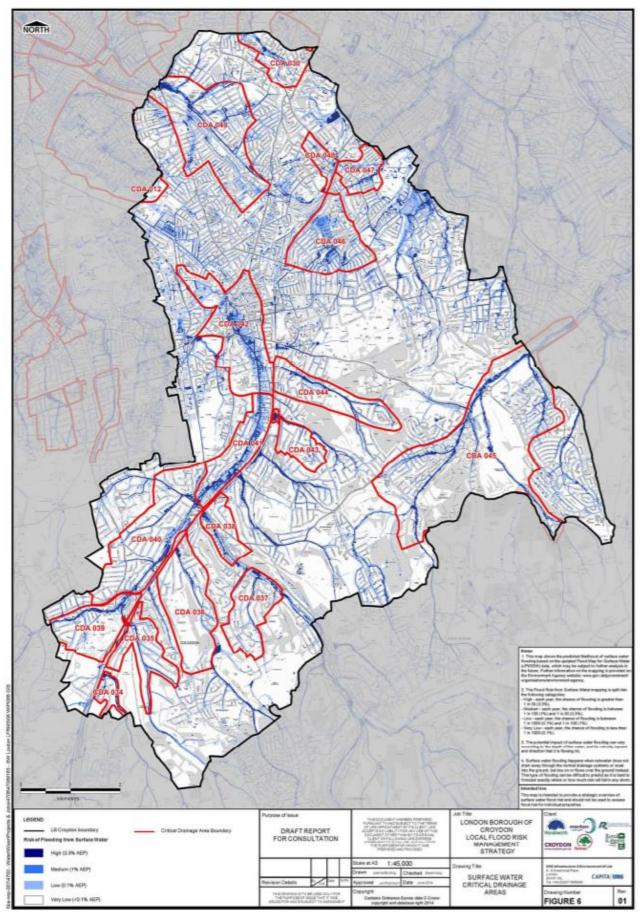


Figure 6 - Surface Water Critical Drainage Areas (2014)

5.1 CDA Flood Risk Summary - CDA_040 Purley Cross

CDA_040 Purley Cross			
Flood Risk Categorisation	Surface water and ordinary watercourse		
Description	 This CDA covers the section of Brighton Road from Coulsdon Town Rail Station northwards to the Purley Cross junction. Brighton Road is located in a natural depression along the former pathway of the River Wandle. During periods of heavy rainfall, surface water flows down the side roads and ponds along Brighton Road resulting in highway flooding and flooding of properties on either side of the highway. Accordingly, reported incidents of flooding are concentrated along Brighton Road. Due to its location in a topographic depression, the pluvial modelling identifies this area to be susceptible to significant depths of flooding. 		
Property Count	Approximately 2316 Non-deprived households and 83 commercial properties flood to a depth of greater than 0.03m.	Approximately 101 Non-deprived households and 20 commercial properties flood to a depth of greater than 0.5m.	
Critical Infrastructure	 A23 TfL red route from London to Brighton 2 Fire Stations Electrical substation Schools Community Centres Residential Homes 		
Validation / History of Flooding	 This area floods almost every year. The Purley Cross junction has historically experienced severe flooding, most notably in July 2007 when approx. 320 properties and 26 schools reported surface water flooding, and the gyratory system including the surface water pumping system was completely submerged beneath 2 to 3 metres of floodwater. There are 16 records of flooding within this CDA since 1961. There are 12 records of pluvial flooding at Purley Cross, Brighton Road, Woodcote High School, Russell Hill Road, Smitham Bottom Lane, The Chase, The Horseshoe and Old Lodge Lane. In addition there are records of sewer flooding at Brighton Road, Old Lodge Lane, Reedham Drive, Foxley Lane and Purley Cross 		



Figure 7 - 2007 Flooding at Purley Cross



Figure 8 - 2015 Flooding at Purley Cross

Croydon Flood Risk Information v1.0

 $^{^2}$ (Non-) Deprived Households: Those households (not) falling into the lowest 20% of ranks by the Office of National Statistics' Indices of Multiple Deprivation.

5.2 CDA Flood Risk Summary - CDA_041 Brighton Road

CDA 041 Brighton Road				
Flood Risk Categorisation	Surface Water, Culverted Ordinary Watercourse			
Description	 Brighton Road is located along the former pathway of the River Wandle. During periods of heavy rainfall, surface water is channelled from higher land in Kenley and Sanderstead towards Purley and ponds along the length of Brighton Road. The Brighton Road is defined as Environment Agency Flood Zone 3a however the watercourse is entirely culverted along this section and joins the River Wandle in neighbouring London Borough of Sutton. Croydon secured Government funding in 2019, to undertake hydraulic modelling of Brighton Road between Purley Cross and the River Wandle, which hope to improve our understanding of the flood risks in this area. 			
Property Count	Approximately 2357 Non-deprived households and 373 commercial properties flood to a depth of greater than 0.03m.	Approximately 163 Non-deprived households and 26 commercial properties flood to a depth of greater than 0.5m.		
Critical Infrastructure	 TfL Red Route (A23) Hospital Fire Station Brighton Road Bus Depot Electrical substation 			
Validation / History of Flooding	 There are records of flooding at more than 8 locations along this section of Brighton Road. During the 20th of July 2007 flood event, reportedly more than 50 properties reported to be affected by surface water flooding along the Brighton Road corridor. The capacity of the surface water drainage system was overwhelmed and the residual surface water resulted in roadway and property flooding. Flooding extended beyond the Brighton Road frontage to adjacent roads and properties. 			

5.3 CDA Flood Risk Summary - CDA_043 South and Central Croydon

CDA 042 South & Central Croydon			
Flood Risk Categorisation	Surface Water, Culverted Ordinary Watercourse		
Description	 This CDA covers the upper extent of Brighton Road extending from Haling Park to Wandle Park. Surface water flows into the channel of the former River Wandle in the area designated as Environment Agency Flood Zone 3a and ponds to significant depths. Surface water is shown to pond beneath the Croydon flyover and the subways beneath Mitcham Road including Booth Road and Bourne Street. 		
Property Count	Approximately 3450 Non-deprived households of which 431 are basements; 327 Deprived households, of which 17 are basements; and 830 commercial properties, of which 464 are basements, flood to a depth of greater than 0.03m.	Approximately 349 Non-deprived households of which 25 are basements; 5 Deprived households, or which 3 are basements; and 49 commercial properties, of which 11 are basements, flood to a depth of greater than 0.5m.	
Critical Infrastructure	 A23 TfL Red Route Fire Station, Duppas Hill Terrace Sewage Treatment Works 14 Electrical substations Police Station, Wellesley Road Croydon Hospital Tram network (Reeves Corner and Central stations) 		
Validation / History of Flooding	 London Borough of Croydon has records of pluvial flooding at 33 locations within this CDA including Wellesley Road (Croydon underpass), Brighton Road, Haling Park Road, Church Street, Cliffe Road, Howard Primary School, Duppas Hill Terrace, North End, Park Lane, Parker Road, Queen Street, Southbridge Place, Waddon Road, Warham Road, Warrington Road, Barlett Street, Selsdon Road, Incidents of sewer flooding have been recorded at Purley Road, Miller Road and North End. Incidents of groundwater flooding have been recorded at Barham Road, Brighton Road and Church Road. 		

6 Groundwater Flood Risk Summary

The borough of Croydon is divided into two distinct areas with respect to bedrock geology. The north of the borough is underlain by impermeable London Clay, whereas the south is underlain by permeable chalk. The Council have 37 records of groundwater flooding in the borough. Instances of groundwater flooding have been reported in a number of areas in Croydon with some regular hotspots in the north of the borough. The most high profile and widespread floods influenced by high groundwater have been associated with the Caterham Bourne in the south of the borough, which caused significant disruption in the winter of 2000-2001 and more recently in early 2014, threatening significant numbers of homes, essential infrastructure and transport networks. **Appendix L** displays the flood risk posed in Croydon from groundwater.

6.1 Caterham Bourne Catchment

The Caterham Bourne is an ephemeral watercourse, meaning it flows intermittently usually after periods of heavy or prolonged rainfall, and is predominantly dry at other times. Historically, it is recorded to flow heavily approximately every 7 years, although smaller flows can be observed more frequently. The bourne rises in Surrey within the district of Tandridge. The source location is reported to vary with three valley flow paths leading towards the Wapses Lodge roundabout on the A22 in Surrey. The EA map the start of the designated main river at Wapses lodge, where the three flow paths combine.

The route of the bourne flows in a North West direction through Whyteleafe and into Croydon, roughly following the course of the A22, through Kenley to Purley Cross in Croydon. The bourne then flows within a culvert, flowing north east under Brighton Road to the balancing pond at the Purley Oaks depot. The bourne continues to flow in a northerly direction, mostly within culverts, eventually joining the River Wandle at Waddon. More information on the catchment can be found in the Caterham Bourne Flood Investigation Report³.

Areas at risk of Groundwater Flooding in the Caterham Bourne Catchment including Caterham, Whyteleafe, Kenley, Purley, South Croydon, Beddington and Carshalton

The Environment Agency provides a Flood Alert service to the groundwater flooding in the Caterham Bourne catchment – the only groundwater flood alert area in London. **Appendix K** displays the catchment area; the Flood Alert Reference Code is 064FAG41Caterham.

6.2 Groundwater Alert for South East London

The Groundwater Flood Alert area has recently been expanded to include areas that have been previously affected or could be affected by groundwater flooding. This new service will mean members of the public living within areas that could be affected by groundwater flooding can register to receive Groundwater Flood Alerts.

3